#### THE UNITED REPUBLIC OF TANZANIA

### PRESIDENT'S OFFICE - REGIONAL ADMINISTRATION AND LOCAL GOVERNMENT





# RESETTLEMENT ACTION PLAN FOR THE PROPOSED REHABILITATION OF BUHONGWADUMP SITE IN MWANZA CITY TO A SANITARY LANDFILL FACILITY

#### **FINAL REPORT**

**NOVEMBER 2016** 

#### **DEFINITION OF TERMS**

**Project Affected Person (PAP):** A Project Affected Person (PAP) is one who, as a consequence of the project, sustains losses as a result of impact on a) land, b) structure, c) immovable asset and/or d) livelihood/incomes. The PAPs have been identified through census survey that forms the bases for this RAP.

PAP's under this project may broadly be classified under the following categories.

Those suffering loss of:-

- ➤ Land and/or assets used for commercial/residential or agriculture purposes
- > Structures and/or assets used for residential or commercial purposes
- ➤ Income dependent on land, structures or assets affected

In addition, the same or additional groups of people will lose land or structures being used as common property, infrastructure, or cultural/religious sites. It was identified that some communities will lose social infrastructures such as religious sites, water facilities, etc.

At a later phase, another category would include people who, during the rehabilitation of the dumpsite, suffer damage to their property caused by construction teams. This could include, for instance, damage to cultivated fields, fruit trees and, possibly, infrastructure such as fences. For this category of PAPs the same compensation principles outlined in this RAP will apply.

**Eligibility for Assistance:** Three groups are entitled to compensation for loss of land or other assets, such as dwellings and crops taken for project purposes, and to resettlement assistance:

- individuals who have formal legal rights to land (including customary and traditional rights recognized under the laws of Tanzania),
- individuals who do not have formal legal rights to land, but have a claim to such land or assets (provided that such claims are recognized under Tanzanian laws or become recognized through a process identified in the resettlement plan),
- individuals who have no recognizable legal right or claim to the land they are occupying (i.e. squatter settlements, disputed ownership).

**Grievance procedures:** Affordable and accessible procedures for third-party settlement of disputes arising from resettlement; such grievance mechanisms should take into account the availability of judicial recourse, community and traditional dispute settlement mechanisms.

**Implementation schedule:** An implementation schedule covering all resettlement activities from preparation through implementation, including target dates for the achievement of expected benefits to resettlers and host communities and terminating the various forms of assistance. The schedule should indicate how the resettlement activities are linked to the implementation of the overall project.

**Costs and Budget:** Tables showing itemized cost estimates for all resettlement activities, including allowances for inflation, population growth, and other contingencies; timetables for expenditures; sources of funds; and arrangements for timely flow of funds, and funding for resettlement, if any, in areas outside the jurisdiction of the implementing agencies.

$\begin{tabular}{ll} \textbf{Mtaa-} Swahili ward to meaning sub-wards, this applies to urban areas/cities , where in rural areas/towns it would be a village. If more than one Mtaa it is known as \begin{tabular}{ll} \textbf{Mitaa.} \\ \textbf{Further elaborated under section 3.2.2} \end{tabular}$

#### **Executive Summary**

Mwanza City Council through President's Office, Regional Administration and Local Government (formerly known as the Prime Minister's Office, Regional Administration and Local Government) of the United Republic of Tanzania (GoT) has applied for a credit from the International Development Association (IDA) for the implementation of the Tanzania Strategic Cities Project – Second Additional Financing (TSCP - AFII) subprojects, which are selected based on a list of priority sub-projects.

Among the priority of the Mwanza city is the construction of engineered landfill for solid waste disposal, including creation of cells, construction of inner and access roads, protection works, storm water drains, leachate discharge facilities and waste collection centres. At this stage it is estimated that the sub-project will cost Tshs 5,500,886,617.60 to accomplish the construction of Phase I of the Works. This project is being considered to be financed under TSCP AFII. This RAP was prepared for the landfill to ensure that the development of the landfill by Mwanza City Council is done in accordance to the Bank safeguards policies, specifically principles of the RPF prepared for the TSCP AF

In preparing the RAP, secondary documents of the project, including the RPF and, ESMF were reviewed. Also, the RAP team visited project site and conducted interview with the PAPS and did a census survey.

The RAP identified about 61 PAPs at the project area. The valuation of land, crops and trees was done for 61 PAPS and the total compensation cost amounts to Tshs1,381,582,027.00. The implementation of the compensation plan shall cost about 150,000,000TShs (excluding the costs for RAP Preparation).

#### **TABLE OF CONTENTS**

DEFINITION OF TERMS	ii
ACKNOWLEDGEMENT E1	rror! Bookmark not defined.
Assignment Summary	iv
TABLE OF CONTENTS	v
LIST OF TABLES	ix
LIST OF FIGURES	X
LIST OF ABBREVIATIONS/ACRONYMS	xi
1.0 INTRODUCTION	
1.1 Background to the project	
1.2 Justification of the project	
1.3Resettlement Action Plan	
1.3.1 Objective and Scope of the RAP	
1.3.2 Rationale of Resettlement Action Plan	
1.4 General overview	
1.5 Disclosure of the Resettlement Action Plan	
1.6 Principles governing the RAP	4 5
1.8 Cut-off Dates	
1.9Approach and Methodology of the Study	
1.9.1 Site Visits	
1.9.2 Public Consultation	
1.9.3 Interviews	
1.9.4 Focus Group Discussions	7
1.9.5 Community Meetings	7
1.9.6 Socio-Economic Survey	8
1.9.7 Census and Asset Inventory	
1.11.8 Asset Valuation	
1.9.9 Data analysis and Reporting	
1.12 Limitations of the study	
3.0 PROJECT DESCRIPTION	10
2.1 Location	
2.2 Project Components	
2.3 Main activities	
2.3.1 Construction phase	
2.3.2 Operation phase	
3.0 POLICY AND LEGAL FRAMEWORK RELATING TO THE	•
3.1 Overview of Policies and Laws Governing Land and Rel	
3.1.1 Constitution of the United Republic of Tanzania 19	
3.1.2 Laws on Property, Compensation, Expropriation	
3.1.3 Land Acquisition3.1.4 Valuation	
3.1.5 Compensation	

3.2.1 Ministry of Lands, Housing and Human Settlement Development	22
3.2.2 Local Government Authorities	24
3.3.3 Natural Resources and Social Management Agencies	
3.3 World Bank Policy OP4.12 (Involuntary Resettlement)	25
3.4 Comparison of the Tanzanian laws with the OP 4.12 and the gaps between	en the two
	26
4.0 SITE DESCRIPTION	33
4.1 Site description	
4.1.1 Topography	
4.1.4 Soil	
4.1.5Structures/Buildings	
4.1.6 Infrastructure/ Utilities	
4.1.7Neighbouring area	
4.1.8Biological Features	
S	
5.0 SOCIO-ECONOMIC INFORMATION	
5.1 Population characteristics	
5.2 Gender Analysis	
5.2.1 Patrilineal System	
5.2.2 Impact of HIV/AIDS on women	
5.2.3 Access to resources (land)5.2.4 Women's involvement in socio-economic activities	
5.3 Age of Affected People	
5.4 Ethnicity	
5.5 Language	
5.6 Economic status of the Affected People	
5.6.1 Source of Income	
5.6.2 Income Levels	
5.6.3 Economic activities found along the project area	
5.7 Land	
5.7.1 Land Tenure	
5.7.2 Land use	
5.8 Social Services available along the affected community	46
5.8.1 Health	46
5.8.2 Water	
5.8.3 Education	
5.8.4 Energy	
5.8.5 Telecommunications	
5.9 Vulnerability among the PAPs	47
5.10 Loss of Their Productive Assets (Trees and Crops)	
6.0 COMMUNITY PARTICIPATION	
6.1 Community Participation Approach	
6.2 Objectives of Public Consultation	
6.3.1 Compensation	
6.3.2 The issue of Resettlement	
6.3.3 Cultural and Traditional Sites	
7.0 COMPENSATION MATRIX AND VALUATION PROPERTIES	56

7.1 Basis for Evaluation	56
7.1.1 Law relating to Land Acquisition and Compensation in Tanz	ania56
7. 2 Assessment of Compensation	
7.2.1 Field Surveys and Procedure	
7.3 Computation of Various Allowances	
7.3.1 Disturbance Allowance	
7.3.2 Loss of Profit	
7.3.3 Partial Loss	58
8.0 ENTITLEMENT FRAMEWORK AND RESETTLEMENT MEASURE	S59
8.1 Identification of PAP and Eligibility Determination	59
8.2 Non-Resident Property Owners Error! Book	
8.3 Transition/Disturbance Allowances Error! Book	
8.4 Land Purchase	
8.5 Land Currently Being Used or Occupied: Agricultural/Residenti	
8.6 Permanent/Annual Crops	
8.7 Vegetable Garden	
8.8 Damage Caused during Construction Work	
8.9 Compensation for Exotic and Fruit Trees8.10 Cemeteries/Graveyards	
8.11Participation and Consultation	
8.12 Entitlement for Compensation	
9.0 COST AND BUDGET/IMPLEMENTATION SCHEDULE FOR RAP.	
9.1 Implementation of RAP	69
9.2 Delivery of Entitlements	
9.3 Costs and Budget	
10.0 GRIEVANCES MECHANISM	73
10.1 Introduction	73
10.2 Dispute Resolution Mechanism	
10.3 Potential Grievance / Disputes	
10.4 Proposed Grievance Management and Redress Mechanism	
11.0 MONITORING AND EVALUATION PARAMETERS, BUDGET AN	
RESPONSIBILITIES FOR RAP IMPLEMENTATION	
11.1 Performance Monitoring	
13.2 Evaluation	
13.3 External Monitoring and Evaluation	
12.0 CONCLUSION AND RECOMMENDATION	
13.0 BIBLIOGRAPHY	
APPENDICES	
APPENDIX 1: SUMMARY OF PAYMENT FOR COMPENSATION	
APPENDIX 2: LIST OF AFFECTED PEOPLEAPPENDIX 3: MINUTES OF CONSULTATIVE MEETINGS	
APPENDIX 3: MINUTES OF CONSULTATIVE MEETINGSAPPENDIX 4: LIST OF CONSULTED STAKEHOLDERS	
APPENDIX 4: LIST OF CONSULTED STAKEHOLDERSAPPENDIX 5: GRIEVANCE REDRESS FORM	
APPENDIX 5: GRIEVANCE REDRESS FORMAPPENDIX 6: LAND/HOUSEHOLD FORM QUESTIONNAIRE	
Zun o. Zun o, in oblitone i otter Qualifornium	

APPENDIX 7: LIST OF NGOS AND CBOS IDENTIFIEDIN THE PROJECT AREA109

#### **LIST OF TABLES**

Table 1.1: Project Affected Persons	6
Table 3.1: Comparison of Tanzanian and World Bank Policies on Resettlement and	
Compensation	27
Table 5.1: Total Populations of Affected People in mitaa Affected by the Project	37
Table 5.2 Number of Affected Household Members (HH + his/her family members)	38
Table 5.3 Number of Affected People with land (with crops/trees)	38
Table 6.1: Various concerns and views as raised by PAPs interviewed by the Survey	
team	51
Table 8.1: Entitlement Matrix	63
Table 9.1: PAP Compensation Package	70
Table 9.2: RAP Implementation Schedule	71
Table 9.3: RAP Implementation Indicative Budget	72
Table 10.1: Process of Addressing Grievances	75
Table 11.1: Monitoring Indicators for Socio-Economic Changes during RAP and Post	
Project Implementation	81

#### **LIST OF FIGURES**

Figure 2.1: Map of Mwanza City showing the project area	11
Figure 4.1: Existing situation at the proposed site (solid waste dumpsite)	33
Figure 4.2: The Topography at the proposed site	33
Figure 4.3: Typical soil at the project site	34
Figure 4.4: Existing structures at the project site	35
Figure 4.5:Mwanza-Shinyanga trunk road and Electric transmission line near the site	e.35
Figure 4.6: Neighbouring near Buhongwa dumpsite area	36
Figure 4.7: Typical vegetation at the project site	36
Figure 5.1: Gender ownership of land in the affected mitaa	
Figure 5.2: Ages of Affected People	41
Figure 5.3: Source of income of the affected people	42
Figure 5.4: Frequency of income of the affected people	43
Figure 5.5: Some of timber trees found along the project area	44
Figure 4.6: Livestock keeping within the dumpsite	
Figure 4.7: Land Tenure System along the project area	45
Figure 5.8: Land size owned by the affected people	46
Source: Socio-economic survey of the affected area 2015	46
Figure 6.1: Socio Economic Survey Team conducting Public Consultative Meetings in	i
mitaa found along the project	50

#### LIST OF ABBREVIATIONS/ACRONYMS

CDA Capital Development Authority

CMT Council Management Team

DC District Commissioner

ESIA Environmental and Social Impact Assessment

GRC Grievance Redress Committee

GoT Government of Tanzania

HIV/AIDS Human Immunodeficiency Virus/ Acquired Immunodeficiency

Syndrome

IDA International Development Association

LGAs Local Government Authorities

MCC Mwanza City Council

MEO Municipal Education Officer

MLHHSD Ministry of Land, Housing and Human Settlement Development

MWAUWASA Mwanza Urban Water and Sanitation Authority

NGO Non-Governmental Organization

PAPs Project Affected Persons

PMO-RALG Prime Minister's Office, Regional Administration and Local

Government

PO-RALG President's Office-Regional Administration and Local Government

RAP Resettlement Action Plan

RoW Right of Way

RPF Resettlement Policy Framework

TANESCO Tanzania Electric Supply Company

TSCP Tanzania Strategic Cities Project

WEO Ward/Mtaa Executive Office

WB/OP World Bank/Operational Policy

#### 1.0 INTRODUCTION

#### 1.1 Background to the project

The Government of Tanzania (GoT) is implementing the Tanzania Strategic Cities Project (TSCP, "the project"). The project development objective (PDO) is to improve the quality of and access to basic urban services in Participating Local Government Authorities (LGAs). This will be achieved through the rehabilitation and expansion of urban infrastructure and institutional strengthening activities aimed at improving the fiscal and management capacities of the Participating LGAs. The Project is being implemented in eight (8) urban LGAs, including Mwanza City Council. The project consists of the following 3 components: Component 1: Core Urban Infrastructure and Services, Component 2: Institutional strengthening, and Component 3: Implementation Support and Preparation of Future Urban Projects. The project is implemented through the President's Office, Regional Administration and Local Government (PO-RALG) (formerly known as the Prime Minister's Office, Regional Administration and Local Government).

During the initial TSCP phase, the participating LGAs/CDA had prioritized infrastructure subprojects. Preliminary costs and all relevant documents, including Environmental and Social Impact Assessments (ESIAs), Environmental and Social Management Plans (ESMPs) and where necessary, Resettlement Action Plans (RAPs) were prepared for the prioritized sub-projects. At project appraisal, it was found that some of the sub-projects could not be incorporated in the final project portfolio due to funding constraints. It was then agreed that these would be considered later in case additional financing become available.

The first such additional financing (AF/AFI) became available in 2014 and the Second Additional Financing (AFII/AF2) is currently being prepared. Since detailed designs for new investments as well as required improvements were not complete prior to appraisal of AFI, an Environmental and Social Safeguards Framework (ESMF) was prepared and publicly disclosed.

Among the priority of the Mwanza city is the construction of engineered landfill for solid waste disposal, including creation of cells, construction of inner and access roads, protection works, storm water drains, leachate discharge facilities and waste collection centres. At this stage it is estimated that the Sub-project will cost Tshs 5,500,886,617.60 to accomplish the construction of Phase I of the Works. This project is being considered to be financed under TSCP AFII. This RAP was prepared for the landfill to ensure that the development of the landfill by Mwanza City Council is done in accordance to the Bank safeguards policies, specifically principles of the RPF prepared for the TSCP AF.

According to the ToR the consultant was contracted to conduct the following tasks:

(a) **Designs** for rehabilitation of the area currently used for dumping, upgrading the portion of the site for waste disposal during intermediate period and the design for formal Sanitary Landfill. In its work, the consultant will take into account

local conditions, regulations and requirements, and will work in close consultation with PO-RALG, Mwanza CC, the Ministry of Lands, Housing and Human Settlement Development (MoLHHSD), the National Environmental Management Council (NEMC) and other relevant stakeholders on existing regulations, guidelines, standards and levels of service expected from them under the assignment

- (b) **ESIA, ESMP** and **RAP** for Buhongwa This task aims at preparing ESIA, ESMP and RAP for the proposed Buhongwa dumpsite/landfill, in accordance to the existing safeguards framework documents. In the case of RAP in accordance in accordance with RPF developed for TSCP AF. Similarly, the ESIA and ESMP shall be prepared in accordance with the Environmental and Social Management Framework (ESMF) for the TSCP AF.
- (c) Development of Operation and Maintenance Plan for the upgraded portion of the waste disposal site to be used during intermediate period and the formal Sanitary Landfill that will be designed.

Since construction of the landfill as explained above will affect 61 PAPs, UWP CONSULTING (T) LTD has been commissioned to prepare Resettlement Action Plan (RAP) for the proposed project in accordance to the RPF.

#### 1.2 Justification of the project

Records show that Mwanza City has a population of 706,453 with average household of 4.7 persons and that 350t of waste per day is produced with only 160t/day collected for disposal. As part of infrastructure upgrade an engineered landfill to serve the city is to be developed to replace the existing site where uncontrolled/crude dumping has taken place for years.

#### 1.3Resettlement Action Plan

#### 1.3.1 Objective and Scope of the RAP

The RAP has been developed based on the principles of the RPF for TSCP AF which was prepared based on the Tanzanian Laws and the World Bank Involuntary Resettlement OP 4.12 to ensure that the project affected persons (PAPs) will not be negatively affected and if so, there are proper measures to mitigate those impacts. To this end the main objectives of this RAP in accordance with the RPF are:

- I. Minimize involuntarily taking of the land and impact on livelihoods through modification in design as much as possible; and
- II. If there are some impacts, as it is the case of upgrading Buhongwa Dumpsite then put mechanisms in place under this RAP to assist the PAPs in their efforts to improve their

livelihoods and standards of living or at least to restore them, in real terms, to preproject level.

#### 1.3.2 Rationale of Resettlement Action Plan

This project shall involve involuntary resettlement, and/or acquisition of land and economic and livelihood issues. The World Bank Operational Policy 4.12, Involuntary Resettlement has been triggered because the project activity causes land acquisition, namely: a physical piece of land is needed and people may be affected because they may have buildings on that land. Cultivating on that land, or they otherwise access the land economically, or any other way which is not possible during and after the project is implemented. Therefore, when the policy is triggered people are compensated for their loss (of land, property or access) either in kind or in cash, of which the former is preferred

#### 1.4 General overview

The consultant had prepared Resettlement plan document covering the following subjects and among other things, performed the following tasks.

- Lays down agreed principles that are applicable to the resettlement and/or compensation exercise;
- Identifies, as far as possible, those people currently living within the proposed project and who will suffer economic losses, lose land, etc.
- Identifies, as far as possible, those people who do not live in the project site but their livelihood, fully or partially, depends on the site (eg farming).
- Describes the legal and institutional framework for dealing with displacement;
- Provides a general socio-economic profile of the people living in areas where displacement is likely to occur;
- Estimates the nature and magnitude of displacement;
- It sets out criteria used to determine eligibility for resettlement, compensation and/or other assistances and what entitlements are due to different categories of PAPs and for different categories of losses caused by the project implementation;
- Indicates how affected assets of individual PAPs are valued:
- Describes how resettlement and/or compensation entitlements will be delivered, including procedures, responsibilities and timing;
- Describes mechanisms for maximizing stakeholder participation and mechanism for addressing grievances;
- Provides an indication of the costs involved.
- Monitoring/evaluation of the impacts and development of monitoring indicators

#### 1.5 Disclosure of the Resettlement Action Plan

RAP document shall be disclosed in the, City website, municipality, ward and among the affected people once it is finalized. In addition, it shall be disclosed in the country and World Bank Info shop. The disclosure of the RAP will allow people and civil society to have access to it and if needed be able to make comment or to ask for clarification before the implementation takes place. During this period members of the public shall be given the opportunity to respond to the RAP, in writing and verbally, to the relevant District City/Municipal Director or Ward Executive Officer who will then present their opinions.

#### 1.6 Principles governing the RAP

- ✓ Resettlement Displacement of people, property and livelihoods will be minimized as much as possible by employing technologies and locating projects infrastructure in such a manner so as to minimize the need to acquire land and property and to cause as little disturbance and disruption as possible;
- ✓ All possible measures will be used to ensure that no people are harmed in any way by construction activities and projects outcomes;
- ✓ Resettlement and compensation planning and implementation activities will be undertaken, PAPs and other relevant stakeholders will be continuously consulted throughout the process;
- ✓ PAPs will be informed about their options and rights pertaining to displacement, compensation and resettlement and about grievances mechanisms available to them;
- ✓ Only PAPs who meet eligibility criteria will be entitled to compensation and relocation measures;
- ✓ Lack of legal rights to land and assets occupied or used will not preclude a PAP from entitlement to resettlement and compensation measures;
- ✓ Compensation, resettlement and rehabilitation entitlements will be provided in accordance with Tanzania laws and procedures as well as OP 4.12, which are spelled out in the RAP;
- ✓ Where compensation, in cash is provided for loss of assets (including housing and other structures), for loss of access to assets or for damage caused to assets, it will be provided on the basis of market value or replacement cost (whichever is the highest) and will include necessary additional costs incurred to achieve full restoration;
- ✓ Specific and additional assistance will be provided for particularly vulnerable people, i.e. widows, orphans, HIV/AIDS victims, elderly people and hand capped people; and pre-construction and construction work on each particular affected site will not commence until PAPs have been satisfactorily compensated and/or relocated.

#### 1.7 Project Affected Persons (PAPS)

A Project Affected Person (PAP) is the one who, as a consequence of the project sustains losses as a result of impact on either one of the following, or all of them;

- a) Land,
- b) Structure,
- c) Immovable asset and/or
- d) Livelihood/incomes.

PAPs have been identified through census survey that forms the bases for this RAP. Table 1.1 below presents the summary of the PAPS for this project and how are they affected.

**Table 1.1: Project Affected Persons** 

Loss Caused	Number of	Remarks
	PAPs	
Land	61	All PAPs in this project own the land in the
		project area
Structures	8	These are houses which are used by the PAPs
		for accommodation only
Livelihood/Income	36	These are PAPs that use the land at the
		project site for farming which is the source of
		livelihood/income
Graves	3	These are PAPs whose graves will be
		affected; 11 graves will have to be removed
Access	0	

#### 1.8 Cut-off Dates

Cut-off dates determine eligibility of persons and their assets and defines the actual date that the affected assets and infrastructure at a particular site were recorded. Assets like land, structures and others which will be created after the cut off dates, they will definitely be ineligible for compensation. Specifically for Buhongwa Dumpsite project, the cut of date is  $10^{th}$  day of June 2015 when valuation exercise for the assets was done.

#### 1.9 Approach and Methodology of the Study

In conducting this study, the team received various information in different sources at national, regional, districts, sub ward/Mtaa and the PAPs themselves. The triangulation of various data collection techniques was necessary in order to elicit the information from the above sources. These methods included review of secondary data, in-depth interviews with key informers, household, livelihood, community and land (farm) questionnaires.

#### 1.9.1 Site Visits

Site visits were undertaken at various periods of the project, including at the time of conducting pre-feasibility and feasibility studies, Socio-economic, Environment Impact Assessment (EIA) and Rapid Environmental and Social Assessment (RESA). The field surveys began on 1<sup>st</sup> day of May 2015 when members of the Consultant's team visited the Project area (BUHONGWA DUMP SITE). Field level observation continued during which time information was collected on the socio-economic and cultural composition of the broader Project area, and issues of importance in the formulation of the Resettlement Action Plan.

#### 1.9.2 Public Consultation

The public consultation involved 2 selected sub wards/Mitaa which include Shibayi and Ngwashi, where Buhongwa dump site is located. The consultative meetings were also conducted at the ward level at Buhongwa, Nyamagana District headquarters, as well as two representatives from Buhongwa Dumping Site Management. The public consultation process was undertaken by the firm that is engaged in RAP, which is UWP Consulting (T) Limited. A number of meetings were held with officials from the regional and district offices, ward and Mtaa governments, community members and other stakeholders.

#### 1.9.3 Interviews

Key informant interviews were held with stakeholders involved in the Project, professionals and experts who have knowledge about the Project's environment, customary laws and traditions, gender issues, religious adherences, and the needs and aspirations of the community. In addition, interviews were held with different Regional, district and Ward level government officials.

#### 1.9.4 Focus Group Discussions

At the start of the project study, Focus Group Discussions (FGDs) were held in two Mitaa affected by the Project to inform participants of the status of the Project, to investigate their issues and concerns as people potentially affected by the Project, and to involve them in the planning process. Those represented were from youth and women, elders, business men, and farmers.

The following points were used as a checklist for discussion amongst the groups:

- Information about the area, including its contemporary history;
- ➤ Knowledge about the Project;
- ➤ The kind of changes people perceive coming to their area as a result of the Project;
- ➤ The threats and opportunities people expect from the Project, and problems/issues of concern and solutions; and
- ➤ Contributions people think they can make to RAP preparation and Project implementation.

#### 1.9.5 Community Meetings

Community meetings were held with PAPs and other stakeholders in the development of the RAP, so as to maximize benefits and minimize adverse impacts by giving the groups the opportunity to participate in the planning and implementation processes of the RAP program.

Two community meetings were conducted in the two affected Mitaa in the Project targeting those community members who are likely to be affected by the Project. The Consultant conducted the meetings with representatives of the ward/Mtaa government.

The objectives of the meetings were:

- ➤ To disseminate information on Project activities, to encourage community interest towards the Project;
- ➤ To create a sense of ownership for the Project, including towards resettlement activities:
- ➤ To encourage participation by inviting contributions towards the selection of resettlement sites:
- To gauge the concerns, fears and expectations of communities about the Project;
- ➤ To determine communities' contributions towards the implementation of the Project, including towards the long-term sustainability of the Project; and
- ➤ To involve communities in the preparation of RAP;

At a later stage the discussion on the entitlements were discussed across all Mitaa affected by the Project. Minutes of meetings were prepared by the Consultant; for clarity and understanding of the meeting proceedings by the local community, minutes were prepared in Swahili. They were signed and stamped by the ward executive officer or the Mtaa chairperson, making the document official. (Refer Appendix 4 below for further clarification).

#### 1.9.6 Socio-Economic Survey

A socio-economic survey was conducted through interviewing all affected people in the Project area, to determine how they may be affected physically, economically and socially. A land (farm) questionnaire was prepared, (Refer Appendix 9 below for further clarification). Four local enumerators were recruited and trained to undertake the survey; recruitment considered gender balance to reduce possible bias in gathering information. The questionnaire was pre-tested, forming part of the enumerator training, and for revision of the instrument

#### 1.9.7 Census and Asset Inventory

To comply with Tanzanian laws and regulation requirements regarding resettlement plans, the Consultant conducted a census and asset inventory among potentially affected communities.

The Asset Inventory comprised a Valuation team carrying out an inventory of affected assets; the Consultant's valuers, with the support of Mitaa leaders. The Valuation Team walked affected areas to determine affected properties, measured affected properties, and confirmed ownership of the asset with the property owner. Information was recorded on a Census and Asset Inventory Form developed prior to the exercise. The Form was counterchecked and signed by the landholder, and representatives of the Mtaa leadership and the Consultant.

#### 1.11.8 Asset Valuation

The asset valuation component of the assignment comprised determining the values of affected properties for compensation once they had been defined and inspected, and in order to compensate affected people before the implementation of the Project. The Consultant was guided by Tanzania Land Regulations and OP 4:12 to govern the process of valuation, hence the Replacement Cost Method of Valuation formed the basis of valuation. In this method the value of the property is determined by reference to the cost of replacing or reinstating the asset (as new) or that of its substitute. The total compensation costs were worked out based on the valued compensation rates and properties affected.

The asset survey and valuation excercise took place from 4<sup>th</sup> to 10<sup>h</sup> May 2015 whereby properties were thus registered and compensation values were determined over this period. Results have been incorporated in a Payment Schedule, providing the principal sources of information on the number and location of affected properties, the name of the landholder, the nature and magnitude of loss, the methods used for valuing land, and loss of income and assessing compensation, and the amount of compensation to be paid. The full Payment Schedule is attached to this report in an Annexure, and a summary is presented in Appendix 1.

#### 1.9.9 Data analysis and Reporting

Raw data was compiled and interpreted through the assistance of the study team. Primary data collected during field survey were analysed with the help of the Statistical Package for the Social Science (SPSS) to get descriptive statistics. The results were conveyed in a form of numbers for quantitative presentations. On the other hand the qualitative data mainly obtained through review of secondary data and interviews was compiled together and tabulated to make a simple presentation suitable for the report.

#### 1.12 Limitations of the study

- Low literacy level of respondents to understand adequately the objectives of the study
- ➤ Some members of the community not willing to provide required data particularly information related to income and expenditure in relation to their affected properties, health status (HIV/AIDS), land ownership (gender).
- Some household/land owners were absent, the social economic team was getting problems to get the required accurate information.
- Poor recording of the information by village government. Most of the information were outdated
- ➤ The ownership of some of the plots were owned by two people based on mutual agreement. During the survey it was difficult for them to agree on which owner should be recorded on the form.

#### 3.0 PROJECT DESCRIPTION

#### 2.1 Location

The project is located at Buhongwa area Nyamagana Municipality Mwanza region. Mwanza Region is one of the regions of Tanzania (Figure 2.1). Mwanza is also Tanzania's second most populous city. The neighbouring regions are Kagera and Geita to the west, Shinyanga to the South, and Mara to the East. Furthermore, Lake Victoria borders the region's north frontier.

Mwanza city is the capital of Mwanza region and is the second largest city in Tanzania after Dar es Salaam. The city is strategically located on the southern shore of lake Victoria in North West Tanzania. It is situated between Latitude 20°15′- 20°45′ South of the Equator and Longitude 32°45′ - 45°38′ East.

Nyamagana is a sister component of Mwanza City along with Ilemela. To the west and north are the larger waters of Lake Victoria. Ilemela lies to the North while Magu and Misungwi borders the district to the East (Figure 2.1). The project area is located about 7.4km from the city center along Mwanza- Shinyanga trunk road.

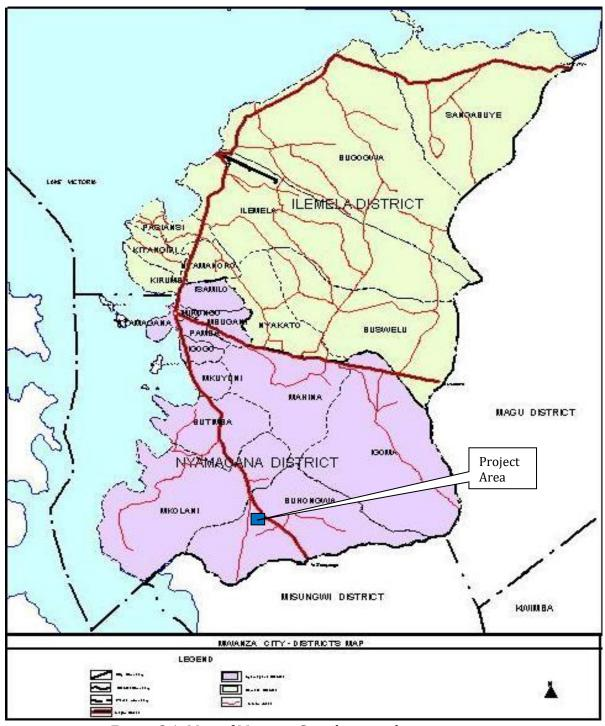


Figure 2.1: Map of Mwanza City showing the project area

#### 2.2 Project Components

The following are the major components of the proposed Buhongwa Landfill;

- Bottom liner system separates waste and subsequent leachate from groundwater,
- Waste Cells where the waste is stored within the landfill,
- Storm water drainage system collects rain water that falls on the landfill site,
- Leachate collection system collects water that has percolated through the landfill itself and contains contaminating substances (leachate),
- Leachate treatment facility artificial and natural facilities so designed to reduce the concentration of leachate to allowable limits prior to disposal,
- Groundwater Monitoring System- Three boreholes surrounding the landfill shall be used as groundwater monitoring stations,
- Covering or cap seals off the top of the landfill,
- A Small Staff Office- A single storey building to be used as office and its associated facilities such as wash rooms, water tank, potable water tap, etc,
- Boundary wall- to limit access,
- Car wash a shaded facility for cleaning waste trucks and other equipment and tools,
- Fixed Weighbridge a structure with facility to weigh in coming trucks loaded with solid waste and,
- Greenery well cared natural and/or man-made gardens to provide immediate carbon sinks within the Landfill area.

#### 2.3 Main activities

The undertaking involves various phases from the planning phase all the way to the construction and operation phase. Each specific phase has its own activities which are elaborated in following sections;

#### 2.3.1 Construction phase

The project is essentially civil works in nature mainly consisting of;

- a. Clearing, leveling, and/excavation of the site
- b. Construction of dikes/bunds
- c. Construction of access and on-site roads
- d. Construction of surface run-on and run off drainage channels
- e. Lying down of liners
- f. Construction of leachate collection and retention systems
- g. Construction of leachate treatment facilities
- h. Construction of landfill gas ventilation/collection system
- i. Setting up of monitoring facilities for ground/ surface water, air and noise pollution
- j. Construction/ provision of fences, gate, office, weighbridge, water and power supplies, sanitation facilities, garage and workshop for heavy equipments and vehicles, cover soil, stockyard and other facilities

#### 2.3.2 Operation phase

Mwanza City Council will also be responsible for ensuring that the solid waste disposal site is managed in environmentally sound manner. The following activities will be performed during the operation phase:

- a. Placement of the waste in cells;
- b. Leveling, covering and compacting of solid waste
- c. Extension/Construction of on-site roads
- d. Environmental monitoring of -dust, noise, leachate, landfill gas, and groundwater quality.
- e. On/ Near site excavation / trenching of soil for cover material
- f. Estimate of traffic volume during the landfill operation phase

#### 3.0 POLICY AND LEGAL FRAMEWORK RELATING TO THE PROJECT

#### 3.1 Overview of Policies and Laws Governing Land and Related Matters

Currently there is no specific "resettlement policy" in Tanzania. However, Tanzania has a good policy, legal and institutional framework for management of social issues related to urban development, land and property acquisition and requirements for full, fair and prompt compensation enshrined in the National Constitution, the Land Policy and Land Acts of 1999 as well as supporting laws and regulations – operating at various levels including local laws and by-laws.

#### 3.1.1 Constitution of the United Republic of Tanzania 1977

Tanzania is made up of two formerly independent countries which united in 1964. Tanzania Mainland and Zanzibar have each a different set of laws and procedures related to land and property rights. Tanzania as used herein refers to the Mainland only.

Tanzania is a multi-party parliamentary democracy. The country is among the poorest nations in the World, but is rapidly developing and enjoying peace and a stable macroeconomic status. The country has a central government, regional administrations and local governments. There are 21 regions, 169 districts for both rural and urban), and 12,500. Tanzania has an area of 945,087 km² and a population of 40 million growing at around 2.5% p.a. with rapid urbanization taking place. Around 30% of the population is urban. Over 80% of the population depends on agriculture, but only 2% of rural land and 20% of urban land is registered. Poverty is still rampant despite macro-economic gains in the past decades.

The *Constitution* of the United Republic of Tanzania 1977 (as amended) in its preamble provides that Tanzania aims at building a democratic society founded on the principles of freedom, justice, fraternity and concord, in which the Executive is accountable to the Legislature composed of elected members and representatives of the people, and also a Judiciary which is independent and dispenses justice without fear or favour, thereby ensuring that all human rights are preserved and protected. The Constitution provides for legislative supremacy of Parliament and independence of the Judiciary. It also embraces the principles of rule of law, separation of powers and a pluralistic political system.

The *Constitution of* the United Republic of Tanzania provides for the rights of citizens to own property and rights for compensation.

Article 24 (1) says:

Every person is entitled to own property and has a right to the protection of his property held in accordance to the law.

#### 3.1.2 Laws on Property, Compensation, Expropriation

The *National Land Policy* (1996) of Tanzania provides guidance and directives on land ownership and tenure rights (equitable distribution of land, access to land by all citizens, rights in unplanned areas etc.) and taking of land and other land based assets. The policy and the Land Laws emanating from it stipulates organization and procedures for valuing assets, delivery of compensation and land disputes resolution. The overall aim of the policy is to promote and ensure a secure land tenure system in Tanzania that protects the rights in land and resources for its entire citizen.

The following principles are the basis of the land policy which the Land laws seek to implement:

- All land in Tanzania is public land vested in the President as trustee on behalf of all citizen;
- Existing rights in and recognized long standing occupation or use of land are clarified and secured by the law
- The rights and interest of citizens in land shall not be taken without due process of law;
- Land has value;
- Full, fair and prompt compensation shall be paid when land is acquired (see subsection iv below on compensation).

The Policy creates a dual system of land tenure concerning public lands: (i) customary rights and

(ii) statutory rights of occupancy. Tenure rights to land can be held by individuals and by communities. Holdings of individuals can be covered by the following:

- Leasehold right of occupancy for varying periods e.g. 33, 66, or 99 years which must be confirmed by a certificate of occupancy; and
- Customary rights of occupancy that must be confirmed by a certificate of Customary Right of Occupancy (*Hati ya Ardhi ya Mila*) and have no term limit. Communities (Villages) are allowed to hold land and to manage it, although they do not formally own the land.

The *Land Act* and *Village Land Act* create three categories of land namely General Land, Village Land and Reserved Land. Besides, there is a category of hazard land.

General land is described as consisting of all land which is neither village land nor reserved land. All urban land falls under this category, except land which is covered by laws constituting reserved land, or that which is considered hazard land. General land is governed by the Land Act and, hence, is under the control and jurisdiction of the Commissioner for

Lands. This ministerial key person has delegated much of the powers to local government land officers. Property rights can be created over general land in terms of a granted Rights of Occupancy for a period of 33, 66 or 99 years confirmed by a Certificate of Title. Longstanding occupation of land except on government land) is recognized as conferring property rights. In the case of land acquisition all occupiers of land irrespective of whether they have a granted right of occupancy or not, are eligible to compensation. Granted rights of occupancy carry conditions including land development and the payment of land rent. Failure to abide with these conditions can lead to the loss of the right.

Village land: is defined as being the land falling under the jurisdiction and management of a registered village. As Tanzania consists of a vast countryside with only a few urban areas, most land in the country is village land. Village land is held under customary tenure and the government can issue customary certificates of tenure to individuals or communities where the village is surveyed and has a Certificate of Village Land. Customary tenure is akin to freehold.

Reserved land: is defined as land being reserved and governed for purposes subject to nine listed laws. It includes: environmental protection areas, such as national parks, forest reserves, wildlife reserves, and marine parks as well as areas intended and set aside for spatial planning and (future) infrastructure development.

The Commissioner for Lands can convert land from one category to the other. By far the majority of land occupiers have no certificates of title, in part because land has to be surveyed before it can be issued with a title. However, there is a lot of "de facto" recognition of property rights for the majority of land occupiers.

#### 3.1.3 Land Acquisition

The *Land Acquisition Act* 1967 is the principal legislation governing the compulsory acquisition of land in Tanzania. Sections 3-18 of the Act empower the President to acquire land in any locality provided that such land is required for public purposes.

The Act provides the procedures to be followed when doing so including: the investigation of the land to see if it is suitable for the intended purpose; notification to the landowners to inform them of the decision to acquire their land before the President takes possession; and payment of compensation to those who will be adversely affected.

If land is required for public purpose the President is required to give a six weeks' notice to those with an interest in the land in question but, if the situation so demands, the notice can be shortened without the need to give explanation. After the expiration of the notice period the President is entitled to enter the land in question even before compensation is paid.

Land Act 1999 clarifies and adds certain aspects to be considered when determining the compensation package. Many other laws have provisions related to land acquisition, but they will always refer back to the Land Acquisition Act and the Land Act. Some of these laws are the

*Village Land Act* (1999), the *Roads Act* 2007, *Urban Planning Act* 2007, *Land Use Planning Act* 2007, Graveyard Act, 1969(Act No. 9/1969); *Mining Act* 2010 and others<sup>1</sup>.

#### 3.1.4 Valuation

The *Land Acquisition Act* (s.14) requires the following to be taken into account in assessing compensation

- (a) take into account the value of such land at the time of the publication of notice to acquire the land without regard to any improvement or work made or constructed thereon thereafter or to be made or constructed in the implementation of the purpose for which it is acquired;
- (b) when part only of the land belonging to any person is acquired, take into account any probable enhancement of the value of the residue of the land by reason of the proximity of any improvements or works made or constructed or to be made or constructed on the part acquired;
- (c) take into account the damage, if any. sustained by the person having an estate or interest in the land by reason of the severance of such land from any other land or lands belonging to the same person or other injurious effect upon such other land or lands;
- (d) not take into account any probable enhancement in the value of the land in future;
- (e) not take into account the value of the land where a grant of public land has been made in lieu of the land acquired;

A practice developed that since land belonged to the public, the valuation for compensation excluded the value of bare land. However, among the clarifications made in the *Land Act* 1999 were:

- (a) to take into account that an interest in land has value and that value is taken into consideration in any transaction affecting that interest; and,
- (b) that in assessing for compensation, the market value of the real property is taken into consideration.

Current practice is guided by the *Land (Assessment of the Value of Land for Compensation)* Regulations, 2001, and the *Village Land Regulations*, 2001, which provide that the basis for assessment of the value of any land and un-exhausted improvement for the purposes of compensation is the market value.

<sup>&</sup>lt;sup>1</sup>The Constitution of the United Republic of Tanzania of 1977 (as amended), the National Land Act (No. 4 of 1999), Village Land Act (No. 5 of 1999), Land Regulations 2001 Subsidiary Legislation, Land Acquisition Act (1967), Land Ordinance (1923 Cap. 113) and Town and Country Planning Ordinance (1956 Cap. 378) contain provisions related to land tenure and ownership in Tanzania.

The full and fair compensation is only assessed by including all components of land quality. Presently in assessing the value of the un-exhausted improvements for compensation purposes, the law emphasizes that the value should be the price that which said improvements can fetch if sold in the open market – market value. But this in normal circumstances is lower than the replacement value but higher than the initial construction cost of the said improvements.

The market value of any land and un-exhausted improvement is arrived at by the use of the comparative method evidenced by actual recent sales of similar properties, or by the use of the income approach or replacement cost method, where the property is of special nature and is not readily transacted in, in the market.

Agriculture and land acts provide for rights of individuals whose property may be acquired and to be compensated according to national laws. The laws set procedures for valuing crops and agricultural production and stipulates that the prices for cash crops will be determined as the average value over the previous year, corrected for inflation. The prices for subsistence crops will be determined as the highest value over the previous year, corrected for inflation. Crop values will be determined based on a combination of staple foods and cash crops. Specifically, the 80/20 ratio of land that a farmer typically has in food crops and cash crops is used to determine the chances s/he would lose food crop rather than a cash crop income.

Another way of valuing agricultural production is through the value of stable crops to be taken as the highest market price reached during the Year. This is based on three factors: (i) Although most farmers grow staple crops mainly for home consumption, they always have the option of selling these crops to take advantage of the market; (ii) Farmers most often purchase cereals when they have run out, during the "hungry season" when prices are high. Compensating at a lower value might put the individual or household at risk. (iii) Averaging the highest price of stable foods yields a high per hectare value that reimburses for the vegetables and other foods that are commonly inter-cropped with staples, but are almost impossible to measure for compensation.

Assessment can only be carried out by a qualified valuer and where the government (national and local) is involved; such assessment must be verified by the Chief Valuer in the government.

A number of national laws have provisions requiring Environmental and Social Planning for investments that may cause adverse environmental impacts to the resource and mitigation measures for individuals affected by development activities. The National Environment Policy, 1997; and The Environment Management Act, 2004 (Act No. 20 /2004). Land-based natural resources that could be affected by land acquisition include agriculture resources (arable land), forests and contained biodiversity and beekeeping, non-renewable mineral resources (including construction materials such as gravel); surface and underground water resources. Each category is governed by one or a set of laws and regulations but all invariably have taken measures to ensure access to use and enjoyment of all Tanzania citizens. The *Local* 

Government (District Authorities) Act No. 7, 1982 and Local Government (Urban Authorities) Act No. 8, 1982 stipulate the functions of District/Urban councils. Issues of land are included as objectives of functions and therefore part of the mandates of local government in their respective areas.

#### 3.1.5 Compensation

The principal of paying compensation for land that is compulsorily acquired exists in both the constitution and in the relevant land laws.

The *Constitution* disallows the deprivation of one's property held in accordance with the law, unless the owner is fairly and adequately compensated.

Article 24 Sub-article (2) of the *Constitution* provides that:

..... it shall be unlawful for any person to be deprived of property for the purposes of nationalization or any other purposes without the authority of the law which makes provision for fair and adequate compensation.

Under the *land Acquisition Act*, 1967, the person whose land is acquired is entitled to be compensated if they so deserve as provided for under section 11 and 12 of the Act. The persons entitled to compensation are those interested or claiming to be interested in such land; or persons entitled to sell or convey the same or as the government may find out after reasonable inquiries.

Under the *Act*, the government is required to pay compensation for the land taken. The compensation may be as agreed upon, or as determined under the Act. The government may in addition to compensation and with agreement of the person entitled to compensation pay compensation as well as give alternative land. There are situation where the government is compelled to give alternative land (e.g. in cases where land was used as a cemetery) in lieu or in addition to compensation. The land granted must be of the same value and held under the same terms as the land acquired, and must be in the same local government authority area unless the person whose land is being acquired consents to be given land elsewhere.

The *Land Acquisition Act* does not provide for compensation where land is vacant. Besides, where land is inadequately developed, compensation is to be limited to the value of unexhausted improvements of the land. The Act restricts compensation to un-exhausted improvements on the land excluding the land or such improvements as land clearing and fencing.

However, provisions in the *Land Act* 1999 over-ride or clarify those in the *Land Acquisition Act*. In the case of compulsory acquisition, the government is required:

To pay full, fair, and prompt compensation to any person whose **right of occupancy or recognized long-standing occupation or customary use of land** is revoked or

otherwise interfered with to their detriment by the state under this Act or is acquired under the *Land Acquisition Act, 1967*;

The question of documented legality is not a key consideration in entitlement to compensation. In practice at least in recent days, compensation has been paid in all cases of people who claim to be landowners and who are adversely affected by the contemplated scheme. However, the definition of beneficiaries has been taken not to include tenants.

In assessing compensation for the land acquired in the manner provided for under this Act, the concept of opportunity cost shall be based on the following:

- (a) Market value of the real property
- (b) Transport allowance
- (c) Loss of profits or accommodation
- (d) Cost of acquiring or getting the subject land
- (e) Disturbance allowance
- (f) Any other cost, loss or capital expenditure incurred to the development of the subject land:
- (g) Interest at market rate to be charged in case of delays in payment of compensation and any other costs incurred in relation to the acquisition.

The Land (Assessment of the Value of Land for Compensation) Regulations, 2001 and the Village Land Regulations, 2001, provide for the amount of compensation to include the value of unexhausted improvements, disturbance allowance, transport allowance, accommodation allowance and loss of profits.

**Disturbance** allowance: This is calculated by applying value of real property by average percentage rate of interest offered by commercial banks on deposits for 12months. The current average rate of the interest obtained on fixed deposits is 8.5%. Therefore the total compensation value, then obtain the 8.5% of the value and add to the previous total. All PAPs that are illegible for any kind of compensation shall receive a disturbance allowance. **Transport allowance** is the actual cost of transporting twelve tons of luggage by road or rail whichever is cheaper within twenty kilometres from the point of displacement.

**Accommodation allowance** is calculated by multiplying the monthly market rent for the acquired property by thirty six months.

**Loss of profit** in the case of business carried out on the acquired property will be assessed by calculating the net monthly profit evidenced by audited accounts where necessary and applicable, and multiplied by thirty six months.

Transport allowance, accommodation allowance and loss of profit do not apply where the land acquired is unoccupied at the date of loss of interest.

Compensation is to be paid promptly but if it is not paid within six months it will attract an interest equal to the average percentage rate of interest offered by commercial banks on fixed deposits.

In the case of agricultural land, compensation is intended to provide a farmer whose land is acquired and used for project purposes to cover the productive values of the land, labour, and crop loss. For this reason, and for transparency, "land" is defined as an area: (i) in cultivation; (ii) being prepared for cultivation; or (iii) cultivated during the last agricultural season. This definition recognizes that the biggest investment a farmer makes in producing a crop is his/her labour. A farmer works on his/her land most of the months of the year.

The major input for producing a crop is the significant labour put into the land each year by the farmer. As a result, compensation relating to land will cover the market price of labour invested times the amount of time spent preparing a plot equivalent to that taken. The market price of the crop lost is considered separately.

The other compensation rates cover the labour cost for preparing replacement land based on a calculated value that would cost a farmer to clear and create replacement land. This value is found by adding together the average costs of clearing, ploughing, sowing, weeding twice, and harvesting the crop. Labour costs will be paid in Tanzania shillings, at the prevailing market rates.

All agricultural labour activities are included for two reasons. First, all land labour will be compensated at the same rate. Second, it is difficult to forecast the growing season that would define acquisition of the land. The eventual consideration is when land compensation covers all investments that a farmer will make. In certain cases, assistance may be provided to land users in addition to compensation payment, for example, if the farmer is notified that his/her land is needed after the agriculturally critical date. Often, the timing coincides with the time when the farmer no longer has enough time to prepare another land without additional labour. Assistance will be provided in the form of labour-intensive village hire, or perhaps mechanized clearing, so that replacement land will be ready by the sowing dates. The farmer will still continue to receive his/her cash compensation so that the compensation can cover the costs for sowing, weeding and harvesting.

Compensation for structures will be paid by replacing at cost, for example, huts, houses, farmout-buildings, latrines and fences. Any homes lost will be rebuilt on acquired replacement land, however cash compensation would be available as a preferred option for structures (i.e. extra buildings) lost that are not the main house or house in which someone is living. The going market prices for construction materials will be determined. Alternatively, compensation will be paid in-kind for the replacement cost without depreciation of the structure. Compensation will be made for structures that are: (i) abandoned because of relocation or resettlement of an individual or household; and (ii) directly damaged by construction activities.

#### Replacement values base on:

- Drawings of individual's household and all its related structures and support services;
- Average replacement costs of different types of household buildings and structures based on collection of information on the numbers and types of materials used to construct different types of structures (e.g. bricks, rafters, bundles of straw, doors etc.)
   For vulnerable groups identified in earlier section of this RAP replacement values will be based on actual replacement cost.
- Prices of these items collected in different local markets;
- Costs for transportation and delivery of these items to acquired/replacement land or building site; and
- Estimates of construction of new buildings including labour required.

#### 3.2 Institutional Framework

Tanzania has no policy on involuntary resettlement, but acts stipulate the various actors in land and natural resources administration and management including acquisition of land, access, use and management of public resources. Taking this and requirement of the World Bank OP 4.12 into consideration, two institutional frameworks comes into play in the development and implementation of the RAP- Central Government Ministries, Department and Agencies and Local Government Authorities:

#### 3.2.1 Ministry of Lands, Housing and Human Settlement Development

The Ministry of Lands, Housing and Human Settlement Development is responsible for policy, regulation and coordination of matters pertaining to land in Tanzania and administers the various land acts: Land Acquisition Act, the Land Act and the Village Land Act. The Ministry is responsible for land use planning, management and land delivery activities specifically surveying and demarcating land/parcel/farms, and provision of land ownership and tenancy in both rural and urban areas.

#### • Minister Responsible for Lands / Land Use Planning:

Established under the Land Policy and the Land Act (Section 8) as the sole authority over all for land matters. The Land Act poses to Minister the duty of policy formulation and implementation of Land Policy and Act. The Minister is directed to perform a number of functions (delegated to the Commissioner for Lands) including issuing permit for using land (other than village or reserved land). Under the Urban Planning Act (Section 5) the Minister ensure incorporation of principles of urban planning in planning processes and use and

development of land. The Minister is empowered to designate any Body or Organ as a planning authority (Section 7 (4)) and to declare any area of land to be a planning area (Section 8(1)).

#### Commissioner for Lands

Established under the Land Policy and Land Act as sole authority responsible for land administration. Land Act (Section 9-11) impose the Commissioner for land as the principal administrative officer and professional officer and advisor to the government in land matters (land allocation, acquisition, registration and land management in general) at all levels. All instances of acquisition of land for public purposes and the need for resettlement and/or compensation have to be referred to the Commissioner. The Commissioner may appoint officers at the appropriate levels of government to administer land other than village land. Has power to delegate the powers to officers at Local Authority or public organization all who work and comply to directives of the Commissioners.

#### • National Land Use Planning Commission

Established under Section 6 &7 of the Land Use Planning Act, as the principal advisory organ of the Government on all matters related to land use. The Commission is comprised of various environmental stakeholder to ensure oversee the best use of land use planning.

#### • Survey and Mapping Division

The Surveys and Mapping Division also provides land survey services to government agencies, maintains geodetic survey control networks, prepares and maintains cadastral and topographic maps for the entire country. The Director of Surveys is responsible for coordinating all public sector mapping activities and for maintaining records of all maps, plans and land surveys which are conducted by government agencies.

#### • <u>Director of Urban Planning</u>

Established under the Urban Planning Act (Section 6) to advise to Minister, issue guidelines, set standards, coordinate and approval of matters related to urban planning.

#### • National Land Advisory Council

Established under the Land Act (Section 17) to advice Minister on Land Policy and institutional framework and organizational structure for land matters.

#### • Land Allocations Committee

Under the Land Act (Section 12) Land Allocation Committees are to be established at central, urban and district authorities to perform duties related to advise of application of Rights of Occupancy.

#### • Chief Government Valuer

Land (Assessment of the Value of Land for Compensation) Regulations, 2001 (Regulation 6) directs that every assessment of the value of land and un-exhausted improvement is verified by the Chief Government Valuer of the Government or Representative.

#### Qualified Valuer

Land (Assessment of the Value of Land for Compensation) Regulations, 2001 (Regulation 5) directs that every assessment of the value of land and un-exhausted improvement is done by a qualified Valuer. The Valuers are government employees of individuals or companies registered as service providers in the lands sector and conduct surveys, property valuation etc.

#### 3.2.2 Local Government Authorities

- o The Local Government system in Tanzania is based on the decentralization policy and is enshrined in the Regional Administration Act (1997), Local Government (District Authorities) Act No. 7, 1982, and the Local Government (Urban Authorities) Act No. 8, 1982. Relevant to this RPF is the later, governing urban authorities.
- Administratively Tanzania is divided into three levels of Local Governments whereby each level has statutory functions with respect to development planning. The three levels with respect to urban authorities are: City / Municipal Councils; Town Councils and Ward; and "Mtaa" (sub-ward) Councils. A City is divided into Municipalities; a Municipal Councils subdivided into Municipal Wards and this into sub-wards or "Mtaa" as the lowest administration unit in urban areas.

The City Councils and Municipal Councils are body Corporate responsible for planning, financing and implementing development programmes within their areas of jurisdiction.

- Municipal Land Department with sections /units for physical planning, surveying, valuation;
- District functional departments including Community Development (communities mobilization and sensitization); Environmental Management Offices (acts as appendages of national environmental authorities);
- Land Tribunals (Municipal, Ward levels) for handling and resolving land-related disputes and grievances;
- Various multi-disciplinary, multi-sectoral technical teams and committees of Councillors responsible for social issues at local government levels.
- Local governments are not replicated at the regional level. Regional authorities provide technical advice and support and exercise supervision to the Municipal councils. Regional and District Commissioners are responsible for co-ordinating and managing central government affairs.

## 3.3.3 Natural Resources and Social Management Agencies Vice President's Office {National Environment Management Council (NEMC) and Division of Environment (DoE)}

NEMC is vested with overall responsibility for screening (allocating the appropriate level of the impact assessment) and reviewing big investments and projects of national significance. NEMC constitutes multi-disciplinary, multi-sectoral Technical Review Committees to review adequacies of environmental impact statements (incl. Environmental Social Management Plans/ Environmental Social Monitoring Plans). NEMC issues recommendations to the government for approval of the project. DoE issue approval (EIA Certificates) for the project to proceed. Mitigation of impacts arising from land acquisition and fulfilment of compensation procedures constitute key project approval criteria.

Units within Sector Ministries/Institutions

These have been established to oversee social matters including supervision and monitoring of implementation of project social management plans, and gender issues.

#### 3.3 World Bank Policy OP4.12 (Involuntary Resettlement)

The overall objectives of the OP4.12 on involuntary resettlement are:

 To avoid or minimize involuntary resettlement and land acquisition where feasible, exploring all viable alternatives of project location and designs.

Where involuntary resettlement and acquisition of land or other assets is unavoidable -

- To conceive and execute compensation as sustainable development programs, providing sufficient investment resources to give the persons displaced by the project the opportunity to share project benefits.
- To consult with displaced and compensated persons and provide them opportunities to participate in planning and implementing resettlement and compensation programs.
- To assist displaced and compensated persons regardless of the legality of land tenure in their efforts to improve their livelihoods and standards of living (income earnings capacity and production levels) or at least to restore them, in real terms, to pre-displacement levels or levels prevailing prior to the beginning of the project implementation, whichever is higher.

This policy covers direct economic and social impacts that are caused by the involuntary taking of land resulting in relocation, loss of shelter, loss of assets or access to assets; or loss of income sources or means of livelihood,

WB Involuntary Resettlement Policy OP 4.12 requires that all projects screened for potential environmental and social impacts be supported/guided by a RPF that identifies involuntary

resettlements under the planned project, identifies impacts i.e. severe economic, social and environmental risks and based on this defines the scope of the resettlement assistant programme (i.e. RAP) for affected persons. However, in Tanzania, there are no explicit requirements for a RPF or RAP. As regards compensation the Tanzania laws requires that only the rightful land or property owner (statutory or customary rights of occupancy) should be compensated, while the WB OP 4.12 requires that any person (whether is rightful owner or not ) who lose or is denied or restricted access to economic resources – including tenants, encroachers, squatters - should be compensated. Although there are no significant discrepancies between WB requirements and Tanzania government's requirements regarding compensation and resettlement of Project Affected People (PAP), as far as the RPF for TSCP-AF and the RAPs for TSCP-AFII infrastructure projects are concerned, the World Bank's safeguard policy will prevail.

# 3.4 Comparison of the Tanzanian laws with the OP 4.12 and the gaps between the two

Laws on land administration in Tanzania are comprehensive but differ in several ways with the Bank's OP 4.12 (Table 3.1). For example, entitlements for payment of compensation are essentially based on the right of ownership, which limits the rights of non-formal occupants like slum dwellers and tenants which the Bank's OP 4.12 policy recognizes. The provision that affected persons are entitled to some form of compensation whether or not they have legal title if they occupy the land by a specified cut-off date is not explicit in Tanzanian laws although in practice these are compensated. Where there is a difference between Tanzanian law and OP 4.12, the latter shall prevail.

Table 3.1: Comparison of Tanzanian and World Bank Policies on Resettlement and Compensation

14010 0	Comparison of Tanzanian and World Bank Policies on Resettlement and Compensation		
Types of affected Persons/Lost Assets	Tanzanian Law	World Bank OP 4.12	Comparison/Gaps
Land Owners	entitled to full, fair and prompt compensation. They also get disturbance allowance, transport allowance, accommodation allowance and loss of profit if they were in actual occupation of the acquired property.  Lost assets are limited to "un-exhausted improvements", that is the land and developments on the land.  The law does not cover economic and social impacts of relocation and as such socio-economic surveys are not part of the land acquisition process	Displaced persons are classified into three groups:  (a) those who have formal legal rights including customary and traditional rights;  (b) those who do not have formal legal rights to the land but have a claim to such land or assets provided that such claims are recognized under the law of the country  (c) those who have no legal rights to the land they are occupying  Land owners under categories (a) and (b) above, are among the PAPs who are entitled to full, fair and prompt compensation as well as other relocation assistance.  Socio-economic impacts to PAPs are taken into consideration in preparing the RAP	There is no gap between Tanzania and OP 4.12 as far as those with formal legal rights and those with recognized customary or land use rights (category a and b). However, for category c, the Tanzanian laws are not recognizing any rights for compensation WB OP 4.12 recognises a wider spectrum of PAPs compared to Tanzanian law including tenants and squatters who do not have legal rights to the land they are occupying. WB OP 4.12 includes squatters among the PAPs who are entitled to resettlement assistance in lieu of the land they occupy, as well as other assistance and compensation for assets other than land.  However, the lost assets in Tanzania are restricted to land and developments on land, and where relevant, loss of profits. The lost assets under OP 4.12 are much wider than land and include loss of access to livelihoods and standard of living and seeks to improve them or at least to restore them to pre-displacement levels  For this Project, the OP 4.12 standard shall apply.
Land Tenants/Squatters	Tanzanian law does not recognize tenants as being entitled to compensation  Squatters may be paid compensation on the	Tenants should be provided resettlement assistance to be able to restore their lives at least to the level before the project.  Squatters may fit category (c) above and	WB 0P 4.12 recognises a wider spectrum of PAPs. The Tanzania spectrum is limited to those who can prove proprietary rights. It does not include tenants
	whims of the government.	are provided resettlement assistance in lieu of compensation for the land they occupy as	WB OP 4.12 includes squatters among the

	Comparison of Tanzanian and World Bank Policies on Resettlement and Compensation		
Types of affected Persons/Lost Assets	Tanzanian Law	World Bank OP 4.12	Comparison/Gaps
Land Users	In some cases however they are not paid. This include those who construct on road reserves  Tanzania law on compulsory acquisition and compensation is limited to those who can prove de jure or de facto land ownership and land use rights. If they encroach in the land illegally or do not have recognizable land use rights they are encroachers or squatters	well as other relocation assistance.  WB OP 4.12 includes displaced persons who have no recognizable legal right or claim to the land they are occupying	PAPs who are entitled to resettlement assistance in lieu of the land they occupy, as well as other assistance.  If the affected person has land use right then there is no difference. However, if the land users are doing it illegally then under Tanzanian laws they are not entitled to any compensation. Under the OP 4.12 any affected person is entitled to some form of compensation or assistance.  For this RAP the WB OP 4.12 would have been used if there were any encroachers; All PAPs are owners of the affected land.
Owners of non- permanent buildings Owners of permanent buildings	Tanzanian law makes no differentiation between owners of permanent and non-permanent buildings. As long as ownership can be proved compensation is payable.  Determination of compensation is based on the market value of the property. In practice though, the depreciated replacement cost approach is used, meaning that PAPs do not get the full replacement cost of the lost assets.	Under the WB OP 4.12 permanent and non- permanent buildings need to be compensated.  Where however, the displaced persons have no recognizable legal rights they are to be provided with resettlement assistance in lieu of compensation for the land they occupy, as well as other assistance.  Cash compensation levels should be sufficient to replace the lost land and other assets at full replacement cost in local markets.	The gap between Tanzania and WB OP 4.12 is about eligibility, which is hinged upon formal or informal ownership.  While, in Tanzania, compensation is based on market value, determined using the depreciated replacement cost approach for developments on land, WB OP 4.12 requires that compensation should be sufficient to replace the lost land and other assets at full replacement cost based on market value.  Under this RAP OP 4.12 was observed, no depreciation of PAPs properties.
Encroachers	Person who encroaches on the area are not entitled to compensation or any form of resettlement assistance.  Encroaches have to demolish their asset without any compensation, if refuse the authority concern will demolish at their cost. It is strictly prohibited to especially to build a house or to plant permanent trees and crops within the unauthorized areas	Person who encroaches on the area after the cut-off date are not entitled to compensation or any form of resettlement assistance	Those who encroaches the area after cut- off date are not compensated.

Comparison of Tanzanian and World Bank Policies on Resettlement and Compensation			
Types of affected Persons/Lost Assets	Tanzanian Law	World Bank OP 4.12	Comparison/Gaps
Timing of compensation payments	Tanzanian law requires that compensation be full, fair and prompt. Prompt means it should be paid within six months, failure to do which attracts an interest rate equivalent to the average rate offered by commercial banks on fixed deposits.  Legally, compensation for the acquired land does not have to be paid before possession can be taken, but in current practice it is usually paid before existing occupiers are displaced.  In practice, compensation is not paid promptly most of the time, and delays are not rectified paying the interest rate as required by the law	WB OP 4.12 displaced persons are provided prompt and effective compensation at full replacement cost for losses of assets directly attributable to the project before any civil work starts	In terms of timing, both Tanzanian laws and WB OP 4.12 require that compensation be paid promptly prior to commencement of civil works.
Calculation of compensation and valuation	According to the Land Assessment of the value of Land for Compensation) Regulations, 2001, as well as the Village Land Regulations, 2001, compensation for loss of any interest inland shall include the value of un-exhausted improvements, disturbance allowance, transport allowance, accommodation allowance, and loss of profits.  The basis for assessment any land and unexhausted improvement for purposes of compensation is the market value of such land.  The market value is arrived at by the use of comparative method evidenced by actual recent sales of similar properties; or by the use of the income approach, or replacement cost method, where the property is of special nature and not saleable.  In practice, with land an attempt is made to establish market value from recent sales, but these are usually not transparent. As for unexhausted improvements in terms of buildings and other civil infrastructure, the depreciated	WB OP 4.12 requires that the displaced persons be provided with prompt and effective compensation at full replacement cost for losses of assets attributable direct to the project.  Replacement cost is the method of valuation of assets that helps determine the amount sufficient to replace lost assets and cover transaction costs. Depreciation is not to be taken into account when applying this method.  For losses that cannot easily be valued or compensated in monetary terms (e.g. access to public services, customers and suppliers, or to fishing, grazing or forest areas) attempts are made to establish access to equivalent and culturally acceptable resources and earning opportunities.	Tanzania law provides for the calculation of compensation on the basis of the market value of the lost land and un-exhausted improvements, plus a disturbance, accommodation, and accommodation allowance, and loss of profits where applicable.  Since depreciation is applied, the amount paid does not in most cases amount to that required to replace the lost assets. Besides, other types of assets (besides land) are not taken into consideration.  Tanzania laws are restricted to land and developments on land, and loss of profits whereas WB) OP 4.12 considers all types of losses, including livelihoods and access, and provision of alternative compensation measures.

Comparison of Tanzanian and World Bank Policies on Resettlement and Compensation			
Types of affected Persons/Lost Assets	Tanzanian Law	World Bank OP 4.12	Comparison/Gaps
,	replacement cost approach is used		
Relocation and Resettlement	Tanzanian laws do not provide for relocation and resettlement. However, there are a few cases where the government has provided both compensation and alternative land, but this has been done at its discretion. In general however, the government feels that it has discharged its duty once compensation is paid, and it is up to the displaced persons to resettle and re-establish themselves elsewhere.	WB OP 4.12 stipulate that where project impacts include physical relocation, measures should be taken to ensure that the displaced persons are: (i) provided with assistance (such as moving allowance) during relocation; and (ii) provided with residential housing, or housing sites, or, as required, agricultural sites for which a combination of productive potential, locational advantages and other factors is at least equivalent to the advantages lost.	Tanzanian law provides for transport allowance for 12 tons of luggage for up to 12 kilometres from the acquired land, provided the displaced person was living on that land.  In lieu of housing accommodation allowance is made in the form of rent for 36 months.  Occasionally, in a discretionary manner alternative land is awarded.
Completion of resettlement and compensation	The government can, under the law, take possession of the acquired land at the end of the notice to acquire period, before paying compensation.  Current practice however is such that possession is usually after the payment of compensation whereby the displaced persons are given time to vacate the land, which is usually as soon as possible	WB OP 4.12 stipulates that it is necessary to ensure that displacement or restriction to access does not take place before necessary measures for resettlement are in place. In particular, taking of land and related assets may take place only after compensation has been paid, and where applicable, resettlement sites and moving allowance have been provided to the displaced persons.	Current land Act of 1999 which is the current practice endeavours to pay compensation before taking possession of the land unlike the <i>Land Acquisition Act</i> , 1967, allows the government to take possession of the acquired land before paying compensation.  For this RAP all PAPs will be compensated before the taking of land for the landfill or the buffer zone.
Livelihood restoration and assistance	There are no legal provisions requiring the government to restore livelihood or to provide assistance towards the restoration of such livelihoods.  Indeed, compensation is not payable in the case of restrictions to access to areas of livelihood opportunities.  Moreover there are no provisions that require the government to pay special attention to vulnerable groups or indigenous peoples	WB OP 4.12 provides that the resettlement plan or policy include measures to ensure that the displaced persons are (i) offered support after displacement for a transitional period, based on a reasonable estimate of the time likely to be needed to restore their livelihood and standard of living; and, (ii) provided with development assistance in addition to compensation measures, such as land preparation, credit facilities, training or job opportunities.	There are no transitional measures provided for under Tanzanian law and practice; nor are there provisions for compensation as a result of restrictions to access to livelihood. The Tanzanian law does not make provisions requiring the government to pay special attention to vulnerable groups in the administration of compensation
Consultation and disclosure	There scanty provisions related to consultation and disclosure in Tanzanian law.	WB OP 4.12 requires that displaced persons are (i) informed about their options and rights pertaining to resettlement; and, (ii)	The provisions in WB OP 4.12 requiring consultation and disclosure have no equivalent in Tanzanian law and practice

Comparison of Tanzanian and World Bank Policies on Resettlement and Compensation			nsation
Types of affected Persons/Lost Assets	Tanzanian Law	World Bank OP 4.12	Comparison/Gaps
	The notice, under the Land Acquisition Act, informs land owners about the President's need to acquire their land, and their right to give objections. The Land Act allows displaced persons to fill in forms requiring that their land be valued, and giving their own opinion as to what their assets are worth.  Since resettlement is not provided for legally, there are no provisions about informing the displaced persons about their options and rights; nor are they offered choice among feasible resettlement alternatives.	consulted on, offered choices among, and provided with technically and economically feasible resettlement alternatives.	The OP 4.12 requirement will be adhered i.e the RAP will be disclosed on various forums
Grievance mechanism and dispute resolution	Under s. 13 of the Land Acquisition Act, where there is a dispute or disagreement relating to any of the following matters:  (a) the amount of compensation;  (b) the right to acquire the land;  (c) the identity of persons entitled to compensation;  (d) the application of section 12 to the land;  (e) any right privilege or liability conferred or imposed by this Act;  (f) the apportionment of compensation between the persons entitled to the same and such dispute or disagreement is not settled by the parties concerned within six weeks from the date of the publication of notice that the land is required for a public purpose the Minister or any person holding or claiming any interest in the land may institute a suit in the High Court of Tanzania for the determination of the dispute.	WB OP 4r.12 provides that displaced persons and their communities, and any host communities receiving them, are provided with timely and relevant information, consulted on resettlement options, and offered opportunities to participate in planning implementing and monitoring resettlement. Appropriate and accessible grievance mechanisms must be established for these groups	The law in Tanzania does not provide for the establishment of grievance resolution mechanisms specific to particular resettlement cases.  This RAP has established GRM in accordance with the OP 4.12

Comparison of Tanzanian and World Bank Policies on Resettlement and Compensation					
Types of affected Persons/Lost Assets	Tanzanian Law World Bank OP 4.12 Comparison/Gaps				
	In practice the government tries to resolve grievances through public meetings of the affected persons.				

Source: RPF (COWI March, 2014)

### 4.0 SITE DESCRIPTION

# 4.1 Site description

The dump site is located at Buhongwa area, Buhongwa ward about 7.4 km from the City centre. Part of the proposed are is currently used as a crude dumping site for the waste that is collected from the city. It is an open space covered by grasses and shrubs. It is accessible throughout the year through Mwanza-Shinyanga trunk Road. Human settlements are just about 5m from the project area.



*Figure 4.1: Existing situation at the proposed site (solid waste dumpsite)* 

# 4.1.1 Topography

The general topography of the proposed project site is of gentle slopes running from a hill separating Buhongwa ward and the dumpsite



Figure 4.2: The Topography at the proposed site

## 4.1.2 Drainage

There is a stream called Nyashishi that passes adjacent about 900m south of the project site. It is a seasonal stream which carry water only during rainy season.

#### 4.1.3 Climate

The City experiences dry season from January to mid-March. This period is followed by three rainy spells, the long rains, normally experienced from March to May, resulting to an average of 1000 mm to 1400 mm of rainfall. The light rains, normally experienced from June to August resulting to average of 100 mm of rainfall. The short rains, normally start in October and ending in December, resulting to an average of 500 mm to 800 mm of rainfall. Due to her location along the coast the City experiences humid tropical climate with temperatures ranging from 24°C to 33°C.

#### 4.1.4 Soil

The big part of the site is covered by greyish clay soil and yellowish gravel soil



Figure 4.3: Typical soil at the project site

## 4.1.5 Structures/Buildings

The proposed project area has got one building which is being used as an office and one truck shade. At the entrance gate there are two walls one on each side and a fence wire of about 200m as seen in the figure 3.4 below. Seven residential houses were also observed at the boundary of the project area.





Figure 4.4: Existing structures at the project site

# 4.1.6 Infrastructure/ Utilities

The site has a potential of having some necessary infrastructures. The TANESCO electricity line and Mwanza-Shinyanga trunk road passes about 50m from the proposed site.



Figure 4.5: Mwanza-Shinyanga trunk road and Electric transmission line near the site

# 4.1.7 Neighbouring area

The proposed site is surrounded by residential houses where as on the other part there is Musabe primary and secondary schools and the remaining part is covered by grasses and shrubs. Nyashishi stream is about 900 from the project site.



Figure 4.6: Neighbouring near Buhongwa dumpsite area

# 4.1.8Biological Features

Large part of the site is covered by grasses and patches of tree bushes. Generally there are no vegetation of ecological or economical importance. At the site there were observed some scavengers and birds searching for food. There were no domestic animals at the project site.



Figure 4.7: Typical vegetation at the project site

#### 5.0 SOCIO-ECONOMIC INFORMATION

The socio-economic survey that took part during field study was accomplished with the aid of one valuer with his assistants as well as representative leader the Ward Executive Officer and/or mtaa chairperson. The local government Authorities had previously informed local communities of the intended RAP activities. The survey team thus compiled a detailed inventory of the types, sizes and conditions of the household/land, and determined the value of compensation to be paid to each PAP for affected household/land. The results of survey and valuation exercise will be presented to President's Office- Regional Administration and Local Government (PO-RALG) in a valuation report, thereby providing principal information on the number and location of affected properties, the nature and magnitudes of losses and displacement, the methods used for valuing household/land, and assessing compensation and the amount of compensation to be paid. Parallel to the valuation exercise, a sociologist with a support of 3 enumerators conducted a socio-economic survey–PAP profile. A census of the affected people was also done.

## 5.1 Population characteristics

Apart from the general population as provided above, the study has presented the population of affected people that are found where the project passes.

Table 5.1: Total Populations of Affected People in Mitaa Affected by the Project

S/N	MTAA	NUMBER OF AFFECTED PEOPLE
1.	Ngwashi	58
2.	Shibayi	3
	TOTAL	61

*Source: Socio-economic survey of the affected people, 2015* 

With regard to the number of population presented in the table above, there are people affected with their houses while others affected with land (with crops/trees) only. There are about 9 household heads (8-male, 1-female) together with their family members and 36 PAPs affected with land (with crops/trees) only. The HH are accompanied by their family members which include wife and children. There is no one who has lost both household and land (with crops/trees).

On part of affected households, there is no any affected household having a fence, or extension. Also, among the affected houses, there is no any affected livelihood (shop, restaurant, guest house, house for rent, genge i.e food kiosk etc.).

On the other hand, almost all land owners interviewed are the ones who are utilizing the identified plots/land. There is no one renting the land except for some who assigned their relatives to cultivate for the sake of feeding their family. The issue pertaining to land (land tenure, land size, land use) found along the project has been discussed in detail on part 6.7 of this chapter.

Table 5.2 Number of Affected Household Members (HH + his/her family members)

HOUSEHOLD HEADS	FAMILY MEMBERS	TOTAL
9 (8-male/1-female)	18 (7-male/11-female)	27

Source: Socio-economic survey of the affected people, 2015

Table 5.3 Number of Affected People with land (with crops/trees)

LAND (WITH CROPS/TREES)	LAND (WITHOUT TREES)	TOTAL
12 (5-male/7-female)	24 (15-male/9-female)	36

Source: Socio-economic survey of the affected People

N.B for more clarification about the affected land/ structures refer Chapter 7 on the aspect—on the use of land.

## 5.2 Gender Analysis

## 5.2.1 Patrilineal System

*Patrilineal* system is a system in which family descent is reckoned through the blood links of males. Typically, names and property follow the male line of descent. With

reference to the situation existing in the project area, the system that exists is of *patrilineal* one. The system has social cultural influence on gender equality, particularly on the accessibility of resources and decision making at household level and the community. One could investigate how the matrilineal communities affect women in accessibility to land ownership. What could be done during the project that all gender gets benefits of the project outputs without affecting their traditions?

The investigation was done on existing communities based support strategies for children with special needs, in particular children orphaned by HIV/AIDS disease and old people. HIV/AIDS have been singled out as one of the possible impact of the project and the disease impacts on the gender was not analysed.

# 5.2.2 Impact of HIV/AIDS on women

The economic survey team via the Municipal HIV/AIDS Coordinator have revealed that there is an increase of HIV/AIDS infection along the project area especially on part of women. The increase of this disease means an increased burden on women labour and more responsibilities of taking care of sick people. Therefore a deliberate effort is required to reduce the spread of the disease. Analysis on how HIV/AIDS affect gender, particularly vulnerable group is discussed in the report as well as possible action to relieve the vulnerable groups. During interviews with PAPs no one answered yes when asked if she was positive.

# 5.2.3 Access to resources (land)

According to the socio-economic survey, land is the most valuable resource. However, land is unequally distributed within gender. Women accessibility to resource is limited and is the man dominated resource. Women's subordinate position limits their access to resources and control over resources and benefits. Women may have access to resources but lack control of the outputs from those resources. It is not secret that women till land, but the produce are controlled by husbands. They do not have access of income gained from agricultural produce, except for those who heads the household. For more clarification on land ownership by gender in as far as this project is concerned, men own 90% and the rest 10% owned by women , refer figure 5.1 below;




Figure 5.1: Gender ownership of land in the affected mitaa Source: Socio-economic survey of the affected people, 2015

#### 5.2.4 Women's involvement in socio-economic activities

The survey team has revealed that women found along the project area are involved in several development (social, political and economic) activities and therefore play both production and reproduction roles. Women are involved mostly in small agriculture and business work which includes production activities, processing and marketing. Apart from playing the reproductive role, women also bear the burden of taking care of the children, the old and the sick.

Among domestic chores that are normally unpaid, that women perform is fetching water, collecting firewood/charcoal, food preparation etc. As observed previously because of the nature and structure of the family relationships women's contribution especially at the family level is not given social recognition it deserves. This explains to a large extent the increasing levels of poverty among women and their low status. Women in the area are also constrained in terms of access to credit facilities, productive resources, education, training opportunities, and appropriate technologies to simplify their work (e.g. heavy work load), skills and knowledge etc. Women have been mobilized to form economic groups as already observed. Women groups that get loans for economic enterprises are being supervised.

The team has managed to visit some of the WOMEN DEVELOPMENT ASSISTING GROUPS (HISA) which are used by women found along the project area in developing their economic status by obtaining loans for conducting their small business.

Additionally, a number of women have been participating in Mtaa development activities than men. This includes activities like construction of laboratories in

secondary schools found in their ward, the project that is assisted by Nyamagana Municipality.

## 5.3 Age of Affected People

According to the socio-economic survey, only (26%) of the household heads are below 40 years. A large majority were aged between 40-49 years (32%) while another 16% reported to have ages above 60 years. Refer to figure 5.2 below;



Figure 5.2: Ages of Affected People Source: Socio economic survey of the affected area-2015

# 5.4 Ethnicity

The dominant ethnic group found in mitaa along the project is the SUKUMA. There are also migrants from the neighbouring Region of Mara (Kurya, Jita, Zanaki, Ngulimi), Shinyanga (Sukuma), Geita (Sukuma) and Kagera (Haya) who come for conducting business, agriculture, fishing etc.

# 5.5 Language

In Tanzania, Swahili is the national language as well as the language spoken by a majority people in rural areas. However, in some instances, the elder population is more acquainted with their mother tongues and this may be the case encountered in many rural areas. Hence, in this project area, Swahili is the main language spoken though we often find some people using the local dialects. The main reason why the area has more than one ethnic language lies on increase of immigrants from the neighbouring regions

like Mara, Kagera, Geita, Shinyanga. The ethnic language spoken in the project area includes Kisukuma, Kikurya, Kijita, Kihaya, Kizanakil language.

## 5.6 Economic status of the Affected People

#### 5.6.1 Source of Income

The socio-economic survey reveals that there are various sources of income found along the project area. This includes agriculture, small business, formal employment, and livestock keeping as well as hand craft activities. The household heads are the ones who are responsible for family income generation, although on the other hand even their wives do the same. The main source of income for the affected people found along the project area is agriculture/small business (31%). There are also PAPs who are engaging on formal employment (5%). These include teachers, police officer etc. Other sources of income include small business (19%), livestock keeping (22%) and hand craft activities (5%). Refer Figure 5.3 below;

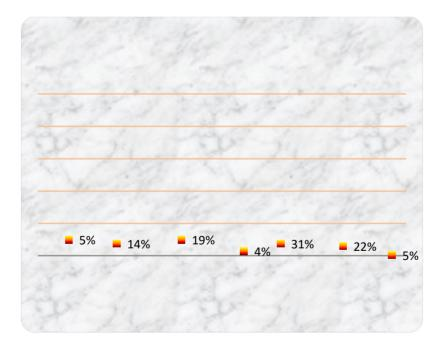


Figure 5.3: Source of income of the affected people Source: Socio-economic survey of the affected area-2015

On the other hand, socio economic survey reveals that 91% of the interviewed respondents engage on informal employment which covers agricultural and business activities. 9% of the respondents have formal employment.

#### 5.6.2 Income Levels

The issue of income among the PAPs is crucial if we wish to establishment a baseline indicator of the economic situation of the affected area. The frequency of income show that only 26% of the affected people have income that is irregular and insecure, 46% with income that is intermittent but stable, and lastly 28% with income that is regular and stable. Refer Figure 5.4 below;




Figure 5.4: Frequency of income of the affected people Source: Socio-economic survey of the affected area, 2015

## 5.6.3 Economic activities found along the project area

## i) Agriculture

This is one of the economic activities practiced by people found along the project. When referring to Figure 5.3 above, 14% of the interviewed respondents engage themselves on agriculture. Also, there are other respondents although engage themselves on other activities but do also practice agriculture as an alternative activity.

Furthermore, majority of the interviewed respondents have revealed that they always cultivate their farms once per year. The most common crops cultivated include maize, beans, sweet potatoes etc. The amount that can be produced by a single household lie between 5-10 sacks (50 kgs) of maize, 1-10 sacks (50 kgs) of beans and 5-50 sacks (50 kgs) of sweet potato.

According to the socio-economic survey, it was discovered that some of PAPs own timber trees since they engage themselves on timber production. According to them 1 acre of trees can cost between 5,000,000/-, 8,000,000/- and 15,000,000/-. The age of tree ranges between 7 – 8 years. The only thing that is claimed by PAPs engaging in this kind of business lies on the scarcity of land since the production itself needs large size of land.



Figure 5.5: Some of timber trees found along the project area Source: Socio-economic survey of the affected people, 2015

# ii) Livestock keeping

This is another economic activity taking part in the affected villages. This activity is practiced in small scale. According to Figure 4.3 above, only 22% of the interviewed respondents keep livestock. For more clarification visit figure below;



#### 5.7 Land

#### 5.7.1 Land Tenure

There are different types of land tenure system in the project area. The most practised one involves buying. The owners who inherited the land from their parents or close relatives have sold most of the land plots found along the project area. The socioeconomic results of the affected people show that 77% got land through buying while 21% through inheritance and the rest 2% received as a gift. Refer to the figure 4.7 below:

Table 6.6 Land tenure
-----------------------

	Frequency	Percent	Valid Percent	Cumulative Percent
buying	35	77	77	77
inheritance	9	21	21	21
gift	1	2	2	2
Total	45	100.0	100.0	100.0

Figure 4.7: Land Tenure System along the project area Source: Socio-economic survey of the affected area 2015

#### **5.7.2 Land use**

There are three main types of land use along the project area. The larger part of the area is used for farming, livestock keeping, and solid and liquid waste dumping. A number of factors influence the use of land. These include the fertility of soils (for crop production), the terrain and the accessibility availability of water for domestic and livestock purposes. On the part of affected people, even with compensation and possible re-location to new areas, some people may not be able to put similar properties they had in the project area due to a number of reasons e.g. skyrocketing prices of new land (for the case of buying), and the psychological effects of moving to new areas, though the study revealed that majority of the affected people do not have big space to move backward and utilize the remaining land, but they may buy land within the same settlement. However, it should be noted that all PAPs along the route do not have land use plans.

## 5.7.3 Land size owned by the affected people

According to the socio-economic survey, majority of the affected people own land between 1 - 2 acres (53%). The other groups own between 3 - 4 acres (28%) while others own 5 acres and above (19%). Refer the figure 5.8 below;



Figure 5.8: Land size owned by the affected people Source: Socio-economic survey of the affected area 2015

#### 5.8 Social Services available along the affected community

#### **5.8.1 Health**

Regarding health facilities, the health sector is well developed in mitaa found along the project area. There is a Nyamagana District Hospital located at Mkuyuni area which provides services in communities found along the project area. There is also a health centre owned by MARIE STOPES TANZANIA located at Nyegezi in Nyamagana District which expands health services which include family planning, youth friendly services as well as cervical cancer screening and treatment. It has to be noted that there is no medical centre located along the project area.

#### 5.8.2 Water

There is a close link between water supply, sanitation, hygiene practices and water-borne diseases such as cholera. Water is not a problem in areas along the project area. Accessibility to water services is extremely good in Nyamagana Municipality about 85% of the population access clean and reliable water. The Municipality is served with MWANZA URBAN WATER SUPPLY AND SANITATION AUTHORITY (MWAUWASA)

which covers 83.65 km total sewerage network serving about 15% of Mwanza City population.

With regard to accessibility of water service in mitaa found along the project, the water service is extremely good. There is no problem of distance in obtaining that service.

#### 5.8.3 Education

The level of education along the proposed project mitaa was found to be generally good. The Buhongwa ward which is located along the project area has secondary and primary schools. This is somehow a good indication of the education status and is a reflection of poverty situation along the project area. Those without formal education are old people aged over 60 years.

## **5.8.4 Energy**

Municipality is connected to the national Grid although the electrical transmission line has not reached to the Community along the project area. Therefore the main source of energy is generators, solar energy and kerosene. Kerosene is mainly used for lighting houses at night. The main source of energy for cooking in the project area is firewood (more than 60% of the project population), followed by charcoal.

#### 5.8.5 Telecommunications

The entire four networks are available along the project area. These Cellular phones include Vodacom, Tigo, Zantel and Airtel. TTCL, Post office, Internet and fax services are also available within the Municipality.

# 5.9 Vulnerability among the PAPs

The survey through its resettlement process has identified PAPs who are vulnerable and likely to be more severe. The criteria of those who fall within families with income below the poverty line (define), families with mentally or physically challenged members, elderly (above the age of 60), women headed households and people suffering from HIV/AIDS have been identified as vulnerable and are eligible for special assistance. Among them, there are 8 elderly PAPs, 1 women headed household, 11 PAPs with income below the poverty line. Generally all PAPs falling under this category need special assistance in running their daily life.

# 5.10 Loss of their Productive Assets (Trees and Crops)

The RAP has tried as much as possible to avoid most of the productive assets to minimize the impacts on PAPs. Resources avoided include various trees including fruit

trees such as mango and timber trees planted closer to the project. However, some of the trees were not avoidable. For more information refer Table 8.1.

#### 6.0 COMMUNITY PARTICIPATION

# **6.1 Community Participation Approach**

Community participated through public consultation meetings that were held with all PAPs and on issues of their compensation. All properties that fall within the right of way have been recorded with measurements. Survey of affected people was initiated to collect data and at the same time to inform PAPs about the project. A compensation valuation was also conducted to all affected properties. The public consultation was organised and conducted by the firm engaging in RAP that is UWP CONSULTING (T) LIMITED. The objectives of the consultations were to introduce the project, explaining the need for land acquisition, compensation principle to be applied as well as of soliciting feedback.

The results of the process were presented in a Social-Economic Impact Assessment (SIA) report submitted to the Prime Minister's Office-Regional Administration and Local Government (PO-RALG). A generalized description of socio-economic and cultural conditions in the MITAA visited; during the public consultation process was also included in the final SIA. Detailed socio-economic survey of potentially affected properties was undertaken. It should be noted that the collected information involved affected households and land (farms).

A number of meetings were held with officials from stakeholders, municipal office, ward and Mitaa governments, and community members. Meetings with people from the Prime Minister's Office-Regional Administration and Local Government (PO-RALG) were held with the aim of obtaining a common understanding of the RoW and the targeted PAPs.

Meetings were also held with municipal officials with the purpose of understanding land value, availability of alternative land to resettle PAPs if necessary.

With ward and Mitaa officials the meetings helped in assessing the understanding, feeling of the affected people and their concerns, identification of the affected households, land (farms) with or without trees/permanent crops, and mobilization of community members to attend and participate effectively in the socio-economic survey. Also, they were responsible in verifying the appropriateness of information collected and act as witnesses to the owners.

Stakeholders meetings were held with the aim to inform them on the importance of providing required information in order to allow for the accurate analysis and realistic RAP to be developed.

The minutes of the meetings were prepared and signed by the ward executive officer and Mitaa government Chairmen/persons. The minutes were also stamped by ward executive officer to make it more official document. For clarity and understanding of the meeting proceedings by the local community, the minutes were prepared in Kiswahili. The minutes of the meetings are attached to this report as **Appendix 3** (Minutes of Consultation Meetings) together with the list of attendee and their signatures. **Appendix 4** (People Consulted) gives a list of persons consulted.



Figure 6.1: Socio Economic Survey Team conducting Public Consultative Meetings in Mitaa found along the project
Source: Socio-economic survey of the affected people, 2015

## **6.2 Objectives of Public Consultation**

During RAP preparation, the consultant held consultations with potentially affected people. The consultation examined among other things:

- > Acceptable alternatives
- > Conditions under which the resettlement will be socially adequate
- Measures required to guarantee that the affected people will enhance or at least restore their livelihoods and living standards
- ➤ Preferences regarding forms of compensation and resettlement assistance
- ➤ Measures to mitigate impacts of resettlement and arrangements for addressing conflicts that might occur during that period.
- ➤ Institutional and organizational arrangements by which displaced people can communicate their concerns to project authorities and participate throughout planning, implementation and monitoring of the RAP.

#### 6.3 Concerns and Views from PAPs

The concerns and views expressed and the results of the consultations are summarized here below;

## **6.3.1 Compensation**

Majority of PAPs consulted raised the concern of compensation. PAPs were very interested to know if they would be compensated and if so, when they should expect the compensation. This concern was raised in almost all 2 mitaa. With reference to SIA report and public consultation meetings conducted by RAP team, almost 100% of PAPs are not ready to provide land freely. According to the survey conducted before attending RAP field survey, it was discovered that there were both affected structures (household) and Land (farms) with trees/permanent crops.

Affected people requested for owners of project to consider their properties i.e household and farms (trees/permanent crops) since those properties are used as household's source of income. Therefore, it is expected that there will be a discussion between the affected people and the owners of the project on the issue of compensation.

Table 6.1: Various concerns and views as raised by PAPs interviewed by the Survey team

S/N	Concern From Which Mtaa/Ward/ Institution	Issues And Concern	Response
1.	City Officials, Ward/Mtaa Government Officers, Local Institutions, Individuals	within project area are given priority in the whole process of	2 2
2.	City Officials, Ward/Mtaa Government Officers, Local Institutions, Individuals	The compensation of affected properties might not be avoided. The Land Act and Village Land Act, 1999 should be considered in the whole process of determining compensation of affected properties.	done in accordance to

S/N	Concern From	Issues And Concern	Response
3,11	Which Mtaa/Ward/ Institution		
3.	Individuals	The community is concerned about the long delay in performing the project although accepted by the individuals. They revealed that the project was introduced since 1998 and not yet performed.	This is a huge development and such projects require sufficient resources PO-RALG is mobilising the resources. It should be noted that introduction of land acquisition for buffer zone of the landfill is a new development,
4.	City Officials, Ward/Mtaa Government Officers, Local Institutions, Individuals	The project will introduce an interaction of people from different places, within and outside Mwanza with consequential HIV/AIDS implications.	There will be special HIV/AIDS program to be run by the contractor
5.	Ward/mitaa government officers, Individuals	Individuals argued that some contractors who perform various project including that of dumpsite construction do not respect local communities and local leadership when working in those areas.	Mwanza City argue locals to be part of the monitoring of the contractor to ensure no mis conduct by the Contractor. The community will be involved in the whole process of dumpsite construction and the Mwanza City will monitor the construction activities this includes ensuring the contractor complies to the ESMP which will also cover social aspects
6	City officials, Ward/mtaa government	Will there be an improvement of the project surrounding environment as a result of the project as the	Currently there has been crude dumping, therefore the proposed

S/N	Concern From Which Mtaa/Ward/ Institution	Issues And Concern	Response
	officers, Local institutions, individuals	current condition at the dumping site is very poor.	project will first rehabilitate the dumping site and upgrade it to a landfill this will improve the condition of the area, by improving the scenic value, reduce odour etc.
7.	City Officials, Ward/Mtaa Government Officers, Local Institutions, Individuals	Majority of villagers are insisting that the owners of the project should help them to find new land to relocate despite the fact that they are not sure if they will be compensated. Compensation should be considered on the affected properties like households, trees and permanent crops	The owners of the project will be required to adhere to the resettlement policy and principles as they are explained in this RAP.
8.	City Officials, Ward/Mtaa Government Officers, Local Institutions, Individuals	Communities were worried that the construction of dumpsite will take a big portion of agricultural land	Please note that land acquired is only for the buffer zone therefore minimal impact on agriculture land. All those who will loose land and crops will be compensated for the loss accordingly to enable them to buy alternative agriculture land in the area.

S/N	Concern From Which Mtaa/Ward/ Institution	Issues And Concern	Response
9.	City Officials, Ward/Mtaa Government Officers, Local Institutions, Individuals	The community insists that the construction of dumpsite will involve the removal of people who used to collect wastes (plastic bottles and plastic bags) for income gain. The place has a number of people scavenging for garbage	Municipal Council must make sure that people dealing with scavenging garbage's are located in another place as an alternative way for their income gain.
10.	City Officials, Ward/Mtaa Government Officers, Local Institutions, Individuals	It was revealed that the construction of dumpsite will be helpful on the rescue of people's health who are working at that dumpsite. The situation which exists to date does risks the health of people living along the project area.	Contractor must make sure that the environment is
11.	Individuals	The community was worried on what happens when the affected person dies before payment of compensation takes place.	The Tanzanian laws reveals that once the owner of the property dies, inheritance goes to a wife, children or next of kin.

In response to the issue of compensation, the consultants responded that the issue of compensation will be considered very careful since and everyone will be compensated in accordance to this RAP regardless of land ownership. Those who own land will be compensated for Land and all assets and those who have encroached or using land will be compensated for their assets and the investment they made on the land regardless of their ownership. The PAPs were told that entitlement matrix has these very clearly.

#### 6.3.2 The issue of Resettlement

Communities wanted to be clear whether the survey leads to the resettlement. They were told that the project lead to resettlement since there are affected structures, crops, etc. PAPs were told to continue with their daily activities until further notice through their ward/Mtaa government.

PAPs went on asking who shall be responsible for paying them the compensation. The survey team responded that it is the implementing agency (The Government of Tanzania) that shall pay the compensation for the project. Furthermore, PAPs were told by the survey team that the project will take place once the fund for construction is obtained.

# 6.3.3 Cultural and Traditional Sites

Comparing to other project, the RAP survey team did not come across any cultural or traditional site in areas where the project is expected to pass. What was discovered is only households/land (farms) with trees/permanent crops.

#### 7.0 COMPENSATION MATRIX AND VALUATION PROPERTIES

The Consultation team of this RAP had to inspect the affected properties and provide value of properties to be affected under this Project. Objective of valuation of the properties were to determine the replacement values of the land, properties and assets, taking into consideration the market value for compensation purposes,

Local government authorities informed local communities of the intended RAP activities and the possibility of relocating residents.

In carrying out field surveys, the Valuer was at all times accompanied by a local leader i.e. Ward/Mtaa Executive Officer (WEO) and/or Mtaa Chairperson who identified the property owners, confirm the boundaries shown by the owner and certified on the field sheets of the count of property. In brief, the following was done:-

- Identification of assets affected by the project and their respective owners,
- Survey team also compiled a detailed inventory of the type, size and condition of the household/land and determined the value of compensation to be paid to each person for the affected household/land,
- Assigning Reference Number to each of the identified case in a pink card,
- Taking notes of the identified properties (household/land) on a preprepared inspection sheet,
- Taking measurements of the land with help of the land surveying team and,
- Ensuring that all entries on the inspection sheets are counter checked and signed by the local leaders and the property owners in the respective location.

#### 7.1 Basis for Evaluation

## 7.1.1 Law relating to Land Acquisition and Compensation in Tanzania

Land acquisition in Tanzania is governed by The Land Acquisition Act, Cap 118 R.E 2002. A provision related to land acquisition in the Town and Country Planning Act is subservient to the provision in Land Acquisition Act.

The Land Acquisition Act is the main law used in Tanzania and is the 'mother Act' when it comes to land acquisition. However, The Land Act, Cap 113 R.E 2002 on part II, elaborates the provision on assessment. Section 3 (1) (g) of the Land Act provides for the full payment, fair prompt compensation to any person whose right of occupancy or recognized long standing occupation or customary use of land is revoked or otherwise interfered with to their detriment by the state under this Act or is acquired under the Land Acquisition Act." Also, the Land Act deals with mainly land tenure and land rights.

It also addresses issues of compulsory acquisition, mortgages and regularization of unplanned areas.

**Article 24 (1)** of **The Constitution of the United Republic of Tanzania (as amended from time to time)** states that, subject to provisions of the relevant laws of the land, every person is entitled to own property, and has a right to the protection of his property held in accordance with law. Moreover, Article 24 (2) of the above mentioned Constitution provides that, it shall be unlawful for any person to be deprived of property for the purposes of nationalization or any other purposes without the authority of law which makes provision for fair and adequate compensation.

The Consultant has planned out the methodology for evaluation of all the losses and determined their replacement cost. The description of the compensations and other resettlement measures to assist each category of eligible persons is also given. The measures are compatible with the cultural preferences of the PAPs. These measures were identified through consulting PAPs. The consultant has described the types and levels of compensation for each type of loss. Matrixes will be used by the team in charge of the implementation of the resettlement plan, and all of them must be user friendly in order to give clear and full answers to the following questions:-

- Which type of compensation for a given loss?
- What rate for that specific compensation?

Based on the results of the census, the evaluation of all the expected losses and of their replacement cost was calculated. For the details, refer the valuation report.

## 7. 2 Assessment of Compensation

#### 7.2.1 Field Surveys and Procedure

In carrying out field surveys, the Valuer was at all times accompanied by a local leader who identified the household/landowner, confirm the boundaries shown by the owner and certified on the field sheets of the cost of property. In brief, the following were done:-

- ldentification of assets affected by the project and their respective owners;
- Survey team also compiled a detailed inventory of the types, sizes and conditions of the land and determined the value of compensation to be paid to each person for affected land.
- Assigning Reference Number to each of the identified case in a pink card;
- Taking notes of the identified properties (land) on a pre-prepared inspection sheet;
- Taking measurements of the land with help of the land surveying team;

Ensuring that all entries on the inspection sheets are counter checked and signed by the local leaders and the property owners in the respective location.

## 7.3 Computation of Various Allowances

#### 7.3.1 Disturbance Allowance

Disturbance allowance is calculated by applying value of real property by average percentage rate of interest offered by commercial banks on deposits for 12months. The current average rate of the interest obtained on fixed deposits is 8.5%. Therefore the total compensation value, then obtain the 8.5% of the value and add to the previous total. All PAPs that are illegible for any kind of compensation shall receive a disturbance allowance.

#### 7.3.2 Loss of Profit

In accordance with section 9 of the Land Regulations of 2001, the net monthly profit obtained from the business associated with the affected properties is assessed (for high incomes), evidenced by audited accounts where necessary and applicable, and multiplied by 36 months in order to arrive at the loss of profit payable. This calculation applies also for such businesses that are only temporarily affected during the Project's construction phase.

#### 7.3.3 Partial Loss

In the case of partial loss, the consultant considered that the entire asset is affected and require compensation. This means that where PAPs are partially affected, the inventory and valuations were made on PAP's entire asset holdings.

#### 8.0 ENTITLEMENT FRAMEWORK AND RESETTLEMENT MEASURES

Resettlement entitlement matrix has been prepared that shows a clear view of each different categories of:

- Impacts of the Project.
- Affected populations/entities,
- Compensation measures,
- Complementary measures.

# 8.1 Identification of PAP and Eligibility Determination

The following are different categories of packages (As per Entitlement Matrix for TSCP-AF) for the resettlement measures to the affected properties;-

- For PAPs who have only structures/house compensation will be cash, based on the replacement cost, taking into consideration the market value.
- For PAPs who have only land, compensation will be cash, based on the replacement cost, taking into consideration the market value. The OP 4.12 preferred option is land for land; under this RAP none of the PAPs opted for the alternative land compensation that was presented to them as an option.
- For permanent crops impacted; compensation will be Cash compensation equivalent to average of last 3 years market value for the mature and harvested crop.
- For Trees Impacted; Cash compensation based on type, age and productive value of affected trees plus 10% premium

## 8.2 Land Purchase

PAPs having formal or customary right over land as well as encroachers willing to purchase land will be compensated to purchase alternative land. During the public consultations the PAPs admitted that land for purchase is available in the wards, districts but prices are very high and it ranges from place to place and locations. Land closer to the road is more expensive while hinterland is relatively cheaper. For instance, the estimated value of the land per acre by MGTs in 2 years back was Tshs1,000,000/-, but according to the existing situation, the price ranges between TSHS. 3,000,000/- to 7,000,000/-

# 8.3Land Currently Being Used or Occupied: Agricultural/Residential

Whenever possible, affected villagers should be given sufficient time to harvest their present crops and should not be forced to abandon them. Efforts will be to ensure that no standing crops are abandoned or destroyed. However, wherever any damage to standing crops is inevitable, it will be eligible to compensation. The loss of existing fruit trees or trees of any economic value will be compensated as per entitlement matrix of this RAP.

## 8.4 Permanent/Annual Crops

Social survey revealed that there are permanent, seasonal or annual crops at the proposed site. These crops include maize, beans, sweet potatoes, groundnuts etc. Some of these crops are permanent while others not; the Tanzanian laws do provide for compensation for permanent crops. However, the owners of the temporal crops should be allowed to harvest their produce before the implementation of the Project. For Standing crops the compensation shall be cash equivalent to average of last 3 years market value for the mature and harvested crop.

## 8.5Vegetable Garden

Existing vegetable gardens as well as flower gardens will also be treated as annual crops meaning that garden owners will be allowed to harvest their vegetables before the construction. Since these vegetables are temporary, the owner is not eligible for compensation and will not be allowed to garden in the project area.

## 8.6 Damage Caused during Construction Work

Reconstruction activities may also cause some additional temporary or permanent damage to land and assets that cannot be identified or quantified during RAP preparation. An example might be construction workers destroy crops or vegetables while accessing particular construction sites. Thus, wherever possible, the construction team/contractor will repair the damage to the satisfaction of the affected person. Affected persons with a claim should be required to complete a compensation claim form and submit it to the construction team/contractor. The construction team/contractor will then negotiate the required compensation measures, which may include repairing the damage or payment of compensation in cash or kind. Payment of compensation should be effected within one month of submission of the claim form.

## 8.7 Compensation for Exotic and Fruit Trees

Large fruit trees, such as avocados and mangoes are important as a source of:-

- > Subsistence food for families,
- Petty market income in some areas and,
- > Shade.

8.1 type of trees found along the project area

S/No.	Type of tree fruit	Total
1	banana	4
2	mango	19
3	avocado	5
4	Orange	3
5	Passion	4
6	Lemon	9
7	Mzambarao	2
TOTAL		46

Critical subsistence trees like (banana, orange, avocado and mango) will be compensated according to the entitlement matrix provided in this RAP which stipulate that Cash compensation based on type, age and productive value of affected trees plus 10% premium

# 8.10 Cemeteries/Graveyards

A total of 11 graves will be affected by the project and will have to be relocated prior to project implementation. Compensation will be paid for expenses related to the relocation of graves such as expenses for ceremonies and labour in connection with exhumation and reburial. The processes of relocating the graves will be participatory and take into account PAPs cultures and values. For this project, PAPs will be compensated ceremonial cost (330,000 each grave) while other costs related to relocation of the grave will be encored by the Mwanza City Council.

## 8.11Participation and Consultation

Finalization of the entitlement packages and the rehabilitation measures shall be done in a participatory manner, with active involvement of the affected communities and local institutions. Regular consultations shall be held with the local community at the time of implementation of the resettlement plan. The implementation process shall be monitored and evaluated by independent agencies and a grievance mechanism be established to identify problems and take appropriate corrective actions.

## 8.12 Entitlement for Compensation

The Table 8.2 below provides different entitlements of PAPs based on RPF for TSCP-AF.

**Table 8.2: Entitlement Matrix** 

Entitlement Matrix							
Land and Assets	Types of Impact	Person(s) Affected	Compensation/Entitlement/Benefits				
Agricultural land	Land under cultivation  Less than 20% of land holding affected  Land remains economically viable.	Farmer/ title holder	Cash compensation for affected land equivalent to replacement value, taking into consideration the market price.				
		Tenant/ lease holder	Cash compensation for the harvest or product from the affected land or asset, equivalent to average market value of last 3 years, or market value of the crop for the remaining period of tenancy/ lease agreement, whichever is greater.				
	Greater than 20% of land holding lost  Land does not become economically viable.	Farmer/ Title holder	Land for land replacement where feasible, or compensation in cash for the entire landholding according to PAP's choice, taking into consideration the market price.  Land for land replacement will be in terms of a new parcel of land of equivalent size and productivity with a secure tenure status at an available location which is acceptable to PAPs. Transfer of the land to PAPs shall be free of taxes, registration, and other costs.  Relocation assistance (costs of shifting + assistance in re-establishing economic trees + allowance up to a maximum of 12 months while short- term crops mature )  Relocation assistance (costs of shifting + assistance in re-establishing economic trees + allowance up to a maximum of 12 months while short- term crops mature )				
		Tenant/Lease holder	Cash compensation equivalent to average of last 3 years' market value for the mature and harvested crop, or market value of the crop for the remaining period of tenancy/ lease agreement, whichever is greater.				

Entitlement Matrix								
Land and Assets	Types of Impact	Person(s) Affected	Compensation/Entitlement/Benefits					
			Relocation assistance (costs of shifting + assistance in re-establishing economic trees + allowance up to a maximum of 12 months while short- term crops mature					
			Relocation assistance (costs of shifting + assistance in re-establishing economic trees + allowance up to a maximum of 12 months while short- term crops mature )					
			Relocation assistance (costs of shifting + allowance).					
Commercial Land	Land used for business partially affected	Title holder/ business owner	Cash compensation for affected land					
	Limited loss		Opportunity cost compensation equivalent to 5% of net annual income based on tax records for previous year (or tax records from comparable business, or estimates where such records do not exist).					
		Business owner is lease holder	Opportunity cost compensation equivalent to 10% of net annual income based on tax records for previous year (or tax records from comparable business, or estimates where such records do not exist)					
	Assets used for business severely affected  If partially affected, the remaining assets become insufficient for	Title holder/business owner	Land for land replacement or compensation in cash according to PAP's choice. Land for land replacement will be provided in terms of a new parcel of land of equivalent size and market potential with a secured tenure status at an available location which is acceptable to the PAP.					
	business purposes		Transfer of the land to the PAP shall be free of taxes, registration, and other costs.					
			Relocation assistance (costs of shifting + allowance)					
			Opportunity cost compensation equivalent to 2 months net income based on tax records for previous year (or tax records from comparable business, or estimates)					
		Business person is lease holder	Opportunity cost compensation equivalent to 2 months net income based on tax records for previous year (or tax records from comparable business, or estimates), or the relocation allowance,					

<b>Entitlement Matr</b>	Entitlement Matrix								
Land and Assets	Types of Impact	Person(s) Affected	Compensation/Entitlement/Benefits						
			whichever is higher.						
			Relocation assistance (costs of shifting)						
			Assistance in rental/ lease of alternative land/ property (for a maximum of 6 months) to re-establish the business.						
Residential Land	Land used for residence partially affected, limited loss	Title holder	Cash compensation for affected land						
	Remaining land viable for present use.								
		Rental/lease holder	Cash compensation equivalent to 10% of lease/ rental fee for the remaining period of rental/ lease agreement (written or verbal)						
		Title holder	Land for land replacement or compensation in cash according to PAP's choice.						
			Land for land replacement shall be of minimum plot of acceptable size under the zoning law/s or a plot of equivalent size, whichever is larger, in either the community or a nearby resettlement area with adequate physical and social infrastructure systems as well as secured tenure status.						
			When the affected holding is larger than the relocation plot, cash compensation to cover the difference in value.						
			Transfer of the land to the PAP shall be free of taxes, registration, and other costs.						
			Relocation assistance (costs of shifting + allowance)						
	Land and assets used for residence severely affected	Rental/lease holder	Refund of any lease/ rental fees paid for time/ use after date of removal						
	Demoising the CC of the C		Cash compensation equivalent to 3 months of lease/ rental fee						
	Remaining area insufficient for continued use or becomes smaller		Assistance in rental/ lease of alternative land/ property						

Entitlement Matrix	K		
Land and Assets	Types of Impact	Person(s) Affected	Compensation/Entitlement/Benefits
	than minimally accepted under		
	zoning laws		Relocation assistance (costs of shifting + allowance)
Buildings and	Structures are partially affected	Owner	Cash compensation for affected building and other fixed assets based
structures			on the replacement cost while taking into consideration the market
	Remaining structures viable for continued use		value.
			Cash assistance to cover costs of restoration of the remaining structure
		Rental/lease holder	Cash compensation for affected assets (verifiable improvements to the
			property by the tenant).
			Disturbance compensation equivalent to two months rental costs
	Entire structures are affected or	Owner	Cash compensation for entire structure and other fixed assets without
	partially affected		depreciation, or alternative structure of equal or better size and quality
	Democratical and the second of the latest		in an available location which is acceptable to the PAP. If cash
	Remaining structures not suitable for continued use		compensation, replacement value, taking into consideration the market price
	for continued use		market price
			Right to salvage materials without deduction from compensation
			Relocation assistance (costs of shifting + allowance)
			Rehabilitation assistance if required (assistance with job placement, skills training)
		Rental/lease holder	Cash compensation for affected assets (verifiable improvements to the property by the tenant)
			Palacetian essistance (costs of shifting + ellowerse equivalent to four
			Relocation assistance (costs of shifting + allowance equivalent to four months rental costs)
			months tental costs)
			Assistance to help find alternative rental arrangements
			Rehabilitation assistance if required (assistance with job placement,
			skills training)
		Squatter/informal	Cash compensation for affected structure without depreciation
		dweller	

Entitlement Matrix								
Land and Assets	Types of Impact	Person(s) Affected	Compensation/Entitlement/Benefits					
			Right to salvage materials without deduction from compensation					
			Relocation assistance (costs of shifting + assistance to find alternative secure accommodation preferably in the community of residence through involvement of the project					
			Alternatively, assistance to find accommodation in rental housing or in a squatter settlement scheme, if available)					
			Rehabilitation assistance if required assistance with job placement, skills training)					
		Street vendor (informal without title	Opportunity cost compensation equivalent to 2 months net income based on tax records for previous year (or tax records from					
		or lease to the stall or shop)	comparable business, or estimates), or the relocation allowance, whichever is higher.					
			Relocation assistance (costs of shifting)					
			Assistance to obtain alternative site to re- establish the business.					
Standing crops	Crops affected by land acquisition or temporary acquisition or easement	PAP (whether owner, tenant, or squatter)	Fair cash compensation equivalent to average of last 3 years market value for the mature and harvested crop.					
Trees	Trees lost	Title holder	Fair cash compensation based on type, age and productive value of affected trees plus 10% premium					
Temporary Acquisition	Temporary acquisition	PAPs (whether owner, tenant, or squatter)	Fair cash compensation for any assets affected (e. g. boundary wall demolished, trees removed)					
livestock	Livestock grazing area affected by land acquisition or temporary acquisition or easement	PAPs (whether owner, tenant, or squatter)	Assistance to obtain alternative site to re-establish livestock grazing area					
Vulnerable groups	Entire structures/ land (with crops/trees are totally affected or	Vulnerable PAPs who are classified as:	Fair cash compensation will be made for any asset affected, which for structures are merely partly affected and do not entail relocation					

Entitlement Matrix								
Land and Assets	Types of Impact	Person(s) Affected	Compensation/Entitlement/Benefits					
	partially affected.	Poor	of the owners who some are the poor and vulnerable PAPs to new					
		Elderly	plots and thus, their livelihoods will not be jeopardized.					
		Women-headed						
		households	Inconvenience allowance to be provided					
		Persons who need	_					
		special assistance	Provision of special assistance and/or medical care, during the					
			resettlement activities.					

## 9.0 COST AND BUDGET/IMPLEMENTATION SCHEDULE FOR RAP

## 9.1 Implementation of RAP

The Prime Minister's Office-Regional Administration and Local Government (PO-RALG) will have the overall responsibility for implementing and monitoring the resettlement process.

In order to effectively implement the RAP, it is better to use systems that are already in place, rather than creating new committees or reporting lines. The PO-RALG has to consult the District who already has in place standing Social Services Committees, which have experience with regard to compensation issues. The committees are chaired by the District Officers.

Therefore, the District Social Service Committees, with assistance from the Ward Executive Committees and the Mtaa Executive Committees, are logically the right parties to take on the responsibility for the coordination, management and monitoring of the practical day-to-day implementation of the resettlement activities, including the disbursement of compensation.

At the local level, the Mtaa Executive Officers (MEO) and the Ward Executive Officer (WEOs) will be critical in the implementation and overseeing of the RAP.

#### 9.2 Delivery of Entitlements

The responsibility for the payment of compensation and the resettlement process lies with PO-RALG.

During the PAP survey, the names and details pertaining to the entire project affected people were documented and can be referred to in Appendix 2 of this RAP. The list of PAPs was confirmed by the relevant ward authority of Buhongwa. Discussions were also held with the relevant ward authority in order to ensure their participation during the RAP implementation process.

Compensation may be paid in cash directly to the individual PAPs. Payments will be made to each PAP by the PO-RALG with assistance from the District Social Services Committees, in the presence of the District Lands Officers, District Community Development Officers, MEO, WEO, and the PAP's spouse or next of kin.

## 9.3 Costs and Budget

An indicative estimate of the various components of RAP is being provided here. The cost of implementation will comprise of compensation for the affected properties, allowances of the staff engaged in RAP implementation, expenses related to public

consultation and information dissemination to respective office overheads. All these should be completed within 6 months. The PAP census undertaken by the Consultant has been used as the baseline information for budget resources.

The compensation amount is based on each individual's entitlement option, calculated on the basis of estimates made during census. Table 9.1 contain the detailed budget for Compensation of PAPs.

**Table 9.1: PAP Compensation Package** 

Compensation Item	(Tshs)
Land	1,036,554,915
Permanent crops/Trees	25,970,344
Disturbance Allowances	89,916,768
Transport Allowances	600,000
Accommodation	3,240,000
Loss of profit	-
Graves	3,300,000
Total	1,381,582,027

Note: None of the PAPs is eligible for loss of business as there is no loss of business under this RAP.

The Consultant has described the different steps and activities that shall be conducted to carry out the full resettlement plan from preparation through implementation. In carrying out compensation process, the following measures will be considered;

- ➤ If necessary, updating of the census and identifying absentees land owners;
- ➤ Disclosure and validation of the list of persons deemed eligible for compensation;
- > Identification of land and clearing;
- > Negotiation for each individual record with the affected land;
- > Payment of cash compensation:
- ➤ Disturbance/shifting allowances should be provided maximum 6 months;
- Assistance to DPs notably to vulnerable groups.

The consultant has described the mechanisms and arrangements for monitoring the resettlement activities.

Table 9.2 below provides for an implementation schedule for the RAP while Table 9.3 provide the budget for the implementation of the RAP which includes cost of monitoring and evaluation derived from the cost for an independent consultant to carry out external evaluation and internal evaluation. It also indicates activities to be undertaken during the road project cycle. During preparation of this implementation schedule, budget constraint is not considered and it is assumed that other inputs to facilitate the plan are adequately available timely. The estimated time for the plan is about one year.

**Table 9.2: RAP Implementation Schedule** 

No	Action		Time frame										
		Jan 2017	Feb 2017	Mar2 017	Apr2 017	May2 017	Jun20 17	Jul 2017	Aug2 017	Sept 2017	Oct20 17	Nov 2017	Dec 2017
1	RAP Implementation												
1.1	Awareness raising meeting												
1.2	Mobilisation												
1.3	Preparation of plots for resettlement												
1.4	Confirmation of PAPs and affected properties												
1.5	Compensation payments												
1.6	Addressing Grievances and Dispute Resolution												
1.7	Monitoring of RAP implementation												
1.8	Evaluation of RAP implementation												
2	Procurement of Contractor												
2.1	Tender award for supervision and construction												
2.2	Mobilisation of contractor												
3	Construction Works												

Note: Land taken for the landfill or the buffer zone will only start once this RAP has been implemented

**Table 9.3: RAP Implementation Indicative Budget** 

	Implementation maleutive Bu	Responsible Agency	
S/N	Task		Cost per activity(Tshs)
1	Preparation of RAP	UWP CONSULTING (T) LTD/ PO RALG, Mwanza City Council	
2	Review of RAP	➤ PO-RALG/WB	
3	Approval of Draft RAP	Ministry Of Lands	
4	Training of RAP team and others in RAP implementers	<ul><li>Consultant</li><li>PO-RALG</li><li>Mwanza City Council</li></ul>	Payment to trainers and trainees allowances 5,000,000/=
5	PAP/Community consultation (ongoing)	<ul><li>Community liaison team</li><li>Mwanza City Council</li></ul>	(Consultant, transport, Stationeries) 1,000,000/=
6	Notification of entitlements	<ul><li>Community liaison team</li><li>Mwanza City Council</li></ul>	2,000,000/=
7	Allowances for RAP team	Mwanza City Council	5,000,000/=
8	Cost to relocate 11 graves	Mwanza City Council	500,000tsheach 5,500,000/=
9	Notification to PAP to vacate the area	<ul><li>Community liaison team</li><li>Project Coordinating team</li></ul>	2,000,000/=
10	Grievance mechanisms and procedures	➤ Grievances redressing Group	Transport and allowances 7,000,000/=
11	Performance monitoring	<ul><li>PO-RALG/WB</li><li>Mwanza City Council</li><li>Independent Consultant</li></ul>	24,500,000/=
12	External evaluation(bi-annual for 3 years)	> Independent Evaluator	30,000,000/=
13	Contingency allowance (5%)	Mwanza City Council	70,000,000/=
		Total	150,000,000/=

#### **10.0 GRIEVANCES MECHANISM**

#### 10.1 Introduction

The RAP will be made available to all concerned people, the appeal structures at various levels, specifying the responsible parties and their response time. Before starting with the grievance sequence and where appropriate (i.e. in case of complaints of minor entity), aggrieved parties will take their complaints to the community or traditional meetings for dispute resolution. Local NGOs will be contracted and involved to hear complaints and attempt to affect a resolution before they enter the legal and administrative appeals hierarchy.

## 10.2 Dispute Resolution Mechanism

Land Acquisition Act details procedures for dispute resolution with respect to compensation. Local authorities could handle the disputes and grievances in the first place. In summary those seeking redress will have to notify local government and ward offices. If this fails, disputes can be referred to district level. Resolution of disputes should be speedy, just and fair and local NGOs that are conversant with these issues could be engaged by the project.

Unresolved disputes can be referred to appropriate level of land courts established by law. If local courts are unable to resolve the disputes application can be made to the High Court of Appeal of Tanzania, this is the highest appellate judge in the system and its decision will be final.

## **10.3** Potential Grievance / Disputes

Potential grievances and disputes that arise during the course of implementation of the resettlement and compensation programme are often related to the following issues:

- Inventory mistakes made during census survey as well as inadequate valuation of properties;
- Mistakes related to identification and disagreements on boundaries between affected individual(s) and specifying their land parcels and associated development;
- Disagreements on plot /asset valuation (eg inadequate compensation);
- Seizure of assets without compensation;
- Divorces, successor and the family issues resulting into ownership dispute or dispute share between in heirs or family;
- Disputed ownership of given Assets (two or more affected individual(s) claim on the same);

- Where affected individual(s) opt for a resettlement based option, disagreement on the resettlement package (unsuitable location of the resettlement site); and
- Problems related to the time and manner of compensation payment.

## 10.4 Proposed Grievance Management and Redress Mechanism

The mechanisms for grievance management and redressed mechanisms are to be "affordable and accessible," and third parties independent of the implementers should be available at the appropriate point in the process. The grievance procedure will be simple, administered in the first instance at the local level to facilitate access, flexibility and open to various proofs taking into account the need for speedy, just and fair resolution of their grievances. The process suggested for resolving individual grievances is presented in **Table 10.1**.

**Table 10.1: Process of Addressing Grievances** 

Step	Reporting Officer /Committee	Officer /Committee members	Time Frame to Redress	Grievance Redressed	Grievance not redressed
1	PAP shall submit grievance in writing to the Sub ward Government and receives an acknowledgement from Village or Street Government as proof. If the PAP is unable to write, the RAP Implementing Agency (RIA) or the Village or Street Government shall record the same on behalf of PAP.	1. Sub ward/Ward Government  2. Representative of RAP Implementing Agency	Upon receipt of grievance, the Sub ward Government with the help of RAP implementing agency shall try to resolve the grievance amicably with the active participation of aggrieved party within 5 working days from the date of file of grievance.	If the grievance is resolved and the PAP is satisfied with Sub ward Government's decision, a report of the same shall be prepared by RIA. A copy of report shall be handover to PAP for record and a copy to be submitted to City for record, case closed.	If the grievance is not resolved, go to Step 2.
2	If PAP is not satisfied with Step 1 decision, the case shall be forwarded to Ward Council with a preliminary report prepared by RIA. The report should have the details of grievance, preliminary assessment of RIA & local government, hearing date and decision of local government.	The members of this committee shall be:  1. Members of Sub ward and Ward Council  2. Representative of RIA  3. PAP Representative  4. Representative of Mwanza City Council	Upon receipt of grievance, the Sub ward and Ward Council if desired may direct RIA to collect further information related to grievance and submit the same to committee for its use while hearing the grievance. The hearing shall be completed within 10 working days from the date of case referred. The date, time and venue of hearing shall be communicated to PAP at least 5 days in advance by RIA.	If the grievance is resolved and the PAP is satisfied with Sub ward and Ward Council decision, a report of the same shall be prepared by RIA. A copy of report shall be handover to PAP for record and a copy to be submitted to Mwanza City Council for record, case closed.	If the grievance is not resolved, go to Step 3.

Step	Reporting Officer /Committee	Officer /Committee members	Time Frame to Redress	Grievance Redressed	Grievance not redressed
3	If PAP is not satisfied with Step 2 decision, the case shall be forwarded to Social Services Committee (SSC) at the District level. This committee shall function as Grievance Redress Committee (GRC) at the district level. The grievance shall be forwarded with all the paper details of case till date to SSC.	1. District Commissioner – Chairman  2. Member, Land office  3. Member, Valuer  4. Member, RAP Implementing Agency  5. Member, PAP representative/ local NGO  6. Member, Representative of Mwanza City Council	Upon receipt of grievance, the GRC if desired may direct RIA to collect further information related to grievance and submit the same to committee for its use while hearing the grievance. The hearing shall be completed within 20 working days from the date of case referred. The date, time and venue of hearing shall be communicated to PAP at least 7 days in advance by RIA.	If the grievance is resolved and the PAP is satisfied with GRC decision, a report of the same shall be prepared by RIA. A copy of report shall be handover to PAP for record and a copy to be submitted to Mwanza City Council for record, case closed.	If the grievance is not resolved, go to Step 4.
4	It is assumed that all the cases shall be solved at GRC level. It may be possible that there are cases which might still remain unresolved at GRC level. For such cases, the PAP shall have option to refer his /her case to Regional	Regional Secretariat     Secretariat     Secretariat     Secretariat     Secretariat     Secretariat	If the case is referred to Regional Secretariat (RS), the details of case file shall be submitted to RS office and the case shall be heard within 45 days from the date of case referred. The PAP shall be intimated 10 days in advance	If the grievance is resolved and the PAP is satisfied with RS's decision, a report of the same shall be prepared by RIA. A copy of report shall be handover to PAP for record and a copy to be submitted to	If the grievance is not resolved, the PAP may take the case to appropriate court.

Step	Reporting Officer /Committee	Officer /Committee members	Time Frame to Redress	Grievance Redressed	Grievance not redressed			
	Secretariat for final amicable solution or to refer the case to Judiciary.	3. Member, Representative of Mwanza City Council	about the date, time and venue of the hearing.	Mwanza City Council for record, case closed.				
5	PAP takes the case to appropriate court. This option shall as much as possible be avoided, and only resorted to as a last option and worst case scenario.	-	-	-	-			
6.								

# 11.0 MONITORING AND EVALUATION PARAMETERS, BUDGET AND RESPONSIBILITIES FOR RAP IMPLEMENTATION

Internal and external monitoring is proposed in the project. Internal monitoring for RAP implementation will be the responsibility of the M & E unit located in the MCC. This M & E unit will regularly report to the Community Liaison Officer in the Mwanza City Council who in turn will report to the Project Coordinator at the Council level . The M & E unit will prepare simple formats for monitoring social plans; the formats will be shared with the PORALG WBWG for approval.

## 11.1 Performance Monitoring

Performance monitoring will have to be carried out as an internal management function. In this case the participation of the affected people in performance monitoring is necessary. The PAPs will elect their representative to participate in the monitoring of the implementation of the RAP. They should also be involved in the identification of indicators for monitoring purposes.

Where possible, cash compensation will be paid directly to the PAPs. The City Social Services Committee, with assistance from the Mtaa and Ward Executive Officers, Mtaa Chairman, will monitor the resettlement process and will be responsible for ensuring that the PAPs are using the compensation fund for the specified purpose.

A simple means of conducting performance monitoring is by measuring progress against a list of required actions and milestones. For example, each month the Mtaa or Ward Executive Officers should document the following indicators:

- > The number of meetings held with the PAPs, content of the discussions meetings, and agreements reached.
- Grievance redress: the number of complaints lodged, how many complaints are being addressed/ action taken, how many have been resolved and how the grievance redress mechanism is functioning;
- > The number of compensation payments made, and the number of pending payments;
- > The number of pieces of land acquired, and the number pending;
- > Progress in relation to targets and delivery of entitlements including compensation awarded for household/land with or without tree/permanent crops.

The Social Services Committees will need to present monthly reports to the PO-RALG to report on the progress of the RAP.

#### 13.2 Evaluation

There will be a mid-term and an ex-post evaluation of the implementation of the RAP. On both occasions, a comprehensive socio-economic survey of the PAPs will be conducted. The results of these surveys will be compared to the baseline information obtained from the census survey to gauge the effectiveness of the resettlement process over time. Socio-economic surveys have verified, among others:

- > Effectiveness of the Rehabilitation assistance
- ➤ Income and living standards of PAPs (before and after rehabilitation)
- ➤ Effectiveness of various institutional arrangements made for the project
- Quality of interaction between PO-RALG and affected people
- > Opinions and perception of local communities regarding the project and resettlement
- > Issues such as change in quality of life among affected PAPS, disruption in lifestyles, etc
- > General issues related to the adequacy of the compensation and resettlement exercise

## 13.3 External Monitoring and Evaluation

The external monitoring of the process will be conducted by an independent agency. The agency, besides reviewing some of the issues being covered under the internal monitoring will also assess/evaluate:

- > Adequacy of compensation
- ➤ Adequacy of project staff and training programmes
- > Effectiveness of the grievance mechanisms.
- > Transparency of entire process
- Consultation and participation with stakeholders
- > Employment opportunities created and availed of
- Changes in livelihoods and incomes among PAPs

During the external evaluation, a social survey will have to be conducted. The information collected on the socio-economic conditions of the affected population at the beginning of the project, before displacement (the baseline information) will be compared with that collected during the evaluation. Thus, any adverse or beneficial socio-economic impacts due to the resettlement process may be determined, such as the impact on income levels, changes in land use, changes in occupation patterns, changes in settlement patterns, etc.

The PAPs will have to be actively involved in impact monitoring, particularly in the identification of indicators. Participatory meetings with the PAPs will be necessary. The cooperation of the Mtaa Executive Officers and Ward Executive Officers is also crucial during these evaluations.

Impact monitoring should be first carried out approximately 6 months after the implementation of RAP, and thereafter annually for a period of at least 2 years. At the end of each evaluation, a report should be submitted to PO-RALG giving details of the evaluation and its findings.

## **11.4 Monitoring Indicators**

Performance monitoring indicators to measure outputs and outcomes of activities have been developed and summarised in the Table 11.1 below;

For each indicator, data to be collected, instrument, time required for follow up and responsible unit is indicated in the Table 11.1

Table 11.1: Monitoring Indicators for Socio-Economic Changes during RAP and Post Project Implementation

		Socio-Economic		cator	Means of	Frequency	Responsible
No.	Component	Impact	Quantitative	Qualitative	Monitoring	/ Timing	Team
1	Compensation	Timely and adequate compensation of the affected properties	All the PAPs are compensated adequately	Less grievances / complaints	Check the list of PAPs and verify that PAPs are compensated	Intensive monitoring will be done on daily and monthly bases until the completion of compensation payment for all the PAPs	PO-RALG and MCC
2	Training	Adequacy of project staff and training programmes	-Number of training carried outNumber of project employees recruited and employed	Effective Project performance	Monitoring methods will be done basing on the data of the number of training carried out, number of employees recruited	Every 3 month	MCC and Consultant

No.	Component	Socio-Economic	Indi	cator	Means of	Frequency	Responsible
NO.	Component	Impact	Quantitative	Qualitative	Monitoring	/ Timing	Team
3	Grievances	Effectiveness of the grievance mechanisms	-Less grievances reported to the project office -Reported and solved grievances -Less land tribunal cases reported	Satisfaction of the PAPs	Project reports on reported and resolved grievances	The first three months after payment of affected properties	MCC/ PO RALG
4	Stakeholders participation	Consultation and participation with stakeholders	-Number of participants attending meetings in the project area -Number of meetings carried out in the project area	-	Check the project records on the meeting minutes	Every month	MCC/ Ward Executive Officer
5	People impoverishme nt	Loss of income sources or productive assets (land with trees/permanen t crops)	-Decreased / increased levels of poverty in the area -Number of income sources / productive assets moved or affected -Number of people who lost	Ownership of asset (land with trees/permanent crops)	MGT development report	Half yearly	-MCC -PO-RALG -Consultant

No.	Component	Component Socio-Economic Indicat		cator	ator Means of		Responsible
NO.	Component	Impact	Quantitative	Qualitative	Monitoring	/ Timing	Team
			productive assets and managed to establish new ones -New economic ventures established in the mitaa				
6	Community cohesion and relations	Community fabrics	Number of community fabrics disrupted / disintegrated	Destruction of community relations and tires	development report	Half yearly	-Consultant -MCC
7	Land resource	Change in land use within the Project area	Number of new plots of land obtained	-Escalating prices of land	-Annual survey reports on assets owned -MGT development report	Once a year	-Municipal Office -PO-RALG -Consultant -MGT
8	Property and livelihood	-Loss of properties:	-Number of alternative employment opportunities created and the number of PAPs employed in formal / informal sector	-people's improved livelihood -Living standards of people whose properties have been lost and the coping mechanism	-Annual survey reports on assets owned -MGT development report	Half yearly	-MCC -PO-RALG -Consultant

No	Component	Socio-Economic	Indic	cator	Means of	Frequency	Responsible
No.	Component	Impact	Quantitative	Qualitative	Monitoring	/ Timing	Team
			-Number of properties lost; and those put in place				
9	Grievances	Grievances recognized as legitimate out of all complaints lodged	Number of legitimate grievances rectified	All legitimate grievances rectified	-Half yearly Interviews -MGT development reports	Half yearly	-Municipal Office -PO-RALG -Consultant -MGT
10	Agricultural Products	Pre-Project production versus present production for crop land	Amount of agricultural production prior to the Project and the present one	Increased / decreased agriculture production per household	-Annual report on agricultural production in the area -VGT development reports	Half yearly	-Municipal Office -PO-RALG -Consultant -MGT

#### 12.0 CONCLUSION AND RECOMMENDATION

This report involved the preparation of RAP for Buhongwa Dumpsite project found within Nyamagana District. In concluding this report, the survey team has come up with the summary of conclusion in as far as the prepared RAP Report is concerned;

- > The project would lead to acquisition of land and resettlement of those people whose land will be affected to a large extent.
- ➤ Modalities for land acquisition, compensation including values of property and resettlement need to be clearly communicated and adequately understood by the PAPs, who should be involved right from the start.
- > The affected people should be adequately consulted and assisted. Awareness creation should thus be conducted before and during project implementation.
- ➤ Public involvement in land acquisition and resettlement process as well as fair and prompt compensations to the PAPs should be prioritized, while giving adequate notices in advance as required by the Land Act.
- Employment opportunities to local communities should be given priority including women and youth.

In preparing this report, the consultant has tried to elaborate relevant information necessary for this RAP. This includes descriptions about the project; the project area; different polices, Legal & Institutional Framework for Resettlement; census and survey of PAPs; Resettlement measures; Valuation, compensation process and implementation schedule; and the Budget & Monitoring. All these were in accordance with the objectives of RAP as per the terms of reference.

Another part of this study involved detailed consultation of all stakeholders; with the involvement of beneficiaries and community participation; where members of the community freely aired their concerns and thus bringing into consideration their preferred alternatives on compensation and re-settlement of affected people.

Thus, all groups were specially considered in this study and attention was given to factors such as compensation arrangement and preferences on resettlement. The consultant also made a census and socio economic survey for PAPs, where a thorough description of impacted area, population and ethnicity, language was determined.

Information has also been given on the main occupation of the affected people; land tenure; details of their livelihoods which includes livestock keeping, business engagement; sources of income and income gender base.

Also, the affected persons received an opportunity of airing their preferred compensation option since there are various forms of compensations. We have also looked at the best way of minimising all negative impacts during relocation. Also, grievance procedures, mechanisms, monitoring and evaluation both internal and external plus indicators have been suggested. The Prime Minister's Office- Regional Administration and Local Government (PO-RALG) will facilitate the arrangement of each PAP payment.

#### 13.0 BIBLIOGRAPHY

Mwanza City Council Profile

MWAUWASA Profile

MOW Environmental Unit; Socio-Economic and Environmental Impact Assessment

Nyamagana Municipal Council Profile

United Republic of Tanzania; The Constitution, as amended from time to time,

United Republic of Tanzania; National HIV/AIDS Policy 2001 (E)

United republic of Tanzania (URT) 2004 & 2002

United Republic of Tanzania ESIA and Audit Regulations (2005),

United Republic of Tanzania, ESIA Guidelines (Draft) 2007

United Republic of Tanzania; Environmental Management Act 2004 (E)

United Republic of Tanzania; Land Act 1999 (E)

United Republic of Tanzania; Land Regulations 2001 (H)

United Republic of Tanzania; Village Land Act 1999 (E)

World Bank Operational Policy on Involuntary Resettlement (OP 4.12) 2001

United Republic of Tanzania, Resettlement Policy Framework for TSCP AF

## **APPENDICES**

## **APPENDICES**

## **APPENDIX 1: SUMMARY OF PAYMENT FOR COMPENSATION**

S/No	Description	No of PAPs	Amount (TShs)
1	Crops	52	25,970,344
2	Land/Farms	61	1,036,554,915
3	Buildings/Structures	6	222,000,000
4	Disturbance Allowance	61	89,916,768
5	Transport Allowance	3	600,000
6	Accommodation Allowance	3	3,240,000
7	Graves	3	3,300,000
8	Loss of Profit	-	-
9	Fair Compensation	61	1,381,582,027

## **APPENDIX 2: LIST OF AFFECTED PEOPLE**

SN	Mtaa	First Name	Middle	Surname	Property	Use of the
			name		Affected	property
1.	Ngwashi	Kokuberwa		Gambeki	Farm	Farming
2.	Ngwashi	Japhet	Juma	Yohana	House	Accommodation
3.	Ngwashi	Emmanuel	Charles	Ndeki	House	Accommodation
4.	Ngwashi	Nicholaus	John	Peter	House	Accommodation
5.	Ngwashi	Annastazia		Kagwe	Farm	Farming
6.	Ngwashi	Tasiana	Andrew	Muyumbirw	Farm	Farming
7.	Ngwashi	James	Mahwahwa	a shilungushel	Farm	Farming
7.	1 vg w asin	Janes	ivialivvalivva	a	Tarin	Turring
8.	Ngwashi	Lushona	Msuka	Shilungu	Farm	Farming
9.	Ngwashi	Thobias	Simon	Msabila	Farm	Farming
10.	Ngwashi	Valentina	Msuka	Shilungushel a	Farm	Farming
11.	Ngwashi	Getruda	Shitungulu	Manoni	Farm	Farming
12.		Karoli	Bilawambis u	Kulula	Farm	Farming
13.	Ngwashi	Abel	Kabadi	Ludahili	Farm	Farming
14.	Ngwashi	Mary	Lukanyaba do	Mahwahwa	Farm	Farming
15.	Ngwashi	William	Lukanyaba do	Mahwahwa	Farm	Farming
16.	Ngwashi	Salome	Mang'ombe	Kusela	Farm	Farming
17.	Ngwashi	Leonard	Makoye	Kaji	Farm	Farming
18.	Shibayi	Salome	Sahani	Nuaitwala	Farm	Farming
19.	Ngwashi	Maria		Shilungushel a	Farm	Farming
20.	Ngwashi	Gerald		Miyaye	Farm	Farming
21.		Wilfred		Mashauri	Farm	Farming
22.	Ngwashi	Cosy	Lutema	Kose	Farm	Farming
23.	Ngwashi	Mathias		Makoye	Farm	Farming
24.	Ngwashi	Pantoni		Bujingwa	Farm	Farming
25.	Ngwashi	Ndalahwa	Lutema	Gambo	Farm	Farming
26.	Ngwashi	Maria		Ntambi	Farm	Farming
27.	Ngwashi	Paulina	Sahani	Vaitwala	Farm	Farming
28.	Ngwashi	Deo	Melkiad	Nyalambwa	Farm	Farming
29.	Ngwashi	Mawazo	Patrick	Mudo	House	Accommodations
30.	Ngwashi	Shikolo		Mahwahwa	Farm	Farming

SN	Mtaa	First Name	Middle	Surname	Property	Use of the
			name		Affected	property
	Ngwashi	John		Lugayila	Farm	Farming
32.	Ngwashi	Teresia		Lugoye	Farm	Farming
33.	Ngwashi	Melkizedeki		Kishumba	Farm	Farming
34.	Ngwashi	Octavian	Simon	Chawala	Farm	Farming
35.	Ngwashi	Makoye		Kose	Farm	Farming
36.	Ngwashi	Majid		Lujio	Farm	Farming
37.	Ngwashi	Rose		Elias	House	Accommodation
38.	Ngwashi	Theresia		Isingo	Farm	Farming
39.	Ngwashi	Leticia		Sesewabo	Farm	Farming
40.	Ngwashi	Elizabeth	Maduka	Mahalambuli lo	Farm	Farming
41.	Ngwashi	UmojaWaWa kaushaMabak iYaSamaki (UWAMASA)			Farm	Business
42.	Ngwashi	Issa	Shaban	Mrisho	Farm	Farming
43.	Ngwashi	Emmanuel	Antony	Janga	Farm	Farming
44.	43B	Kisi	Jumanne	Balili	Farm	Farming
45.		Tabu		Rashid	Farm	Farming
46.	Ngwashi	Anastasia		Lugoye	Farm	Farming
47.	Ngwashi	Nungu	Bahebe	Shiyumbi	Farm	Farming
48.	Ngwashi	Leticia	Masingija	Ndalo	Farm	Farming
49.	Ngwashi	Mwipagi	Busumabu	Masalu	Farm	Farming
50.	U	Henry	Gita	Jumanne	Farm	Farming
51.	Ngwashi	Lulinda	Ngeleja	Kahena	Farm	Farming
	Ngwashi	Rozalia	Charles	Mgando	Farm	Farming
	Ngwashi	Isack	Wilbard	Kamugisha	Farm	Farming
54.	Ng'washi	Unkown c/o Mwenyekitiw aNg'washi			Farm	Farming
55.	Ngwashi	James	Charles	Mlangila	House	accommodation
56.	Ngwashi	Agnes	Hussein	Ihonde	Farm	Farming
57.	Ngwashi	Saada	Moshi	Kiungi	Farm	Farming
58.	Ngwashi	Joachim	Kalulu	Bonaventure	Farm	Farming
59.	Ngwashi	Shaban	Mohamed	Mkwanga	Farm	Farming
60.	Ngwashi	Simon	Lupaga	Lugoye	Farm	Farming
61.	Ngwashi	Adelina	Melickzede ki	Kishumba	Farm	Farming

#### APPENDIX 3: MINUTES OF CONSULTATIVE MEETINGS

MHITASAGEI NA HABOGZI KUHUSU WIENZI WA DOMPO ENTO LA BUHONGUA (I) SINT MUONZA TRREHE 03/05/2015. AGENDO I UFUNGUZI WO MILLTOND Utambulisho wa wageni, Ofise Mtendaji wa Kata ya Bukonges Mr. Benedict! Kabadi, ahsimune mide is par 11:06 from absimence so knews Kuleze Jus y ujio u moradi, Bardo ys hapo altos repas yo Kunukerikisho Whusik when your Notos Made Mr. Christian Lugurile. Mr. Christian Lugurile aliense Kuelveen Jun ya njo vske kun enetoke kempun ga U.W.P no lingachilis oza woodo Bonk (Benhi ya chinis). Benki ya chinis ilitar fedh ya lavendeliz Nicejiji yani Misazo i taiweno na pesa kin ziti -belis una medhumini ya tenboresko barabara 20 miji. Misaya moji ya mependikan chipendeuero upinzo us dampo. Mtos made aliendeles kueleres kuns sisi skughul hir, uson usho'nahi kupika ro kujunga (SIA) Sociel import Assessment its one home enco hito le dampo habine vatu vancoist. ndani ya danipo takini kumbe kumavatu kanasishi ndani ya eneo le danipo. Mtaelanu aliendaleo kuelezeo kuna huwezi when face damps waket king water warravish. enes le dampo. Kathe enes le dampo kunobaacthi yo water whitevaires enes la dampo mmojs wood m' Augus wa Kiernjejs ala's and wella mehegi notan' y enes le damps,
kun este bengine estatuja kujanya
tathinimi ya mah' / makar' ya watu ete progra
kutingana no hah' hakisi ya mah' ilivyo. Sherie je demoso in seme teus tutoko enes le chango tet him talans hime rembali fulmi no A. . land

Notice in Mke Kate us knowled he hards in he had be an in the har summer of he have in he had a he hards in he had a he Nohige Legeraile abreaking kur Kursens Ele mejs ja uspo ja Benki ja dinis ni kuleta haenda-leo Srijo Kasmwanganiga Mwananchi, na wananch Lako tayari kunpokeo mozdi Pamoja na kulipus Sitahiki zetu na mozdi ni maendeleo ya nchi Ndg June kantige such estatujo vate Is atalulatione no hat hels ys notipo? Repinis une marko bakratakung viljas kapinis una marko bakratakung viljas vinonyotumika tupimis mak ya mkusika. Mendaji La kata ya Buhongur ndugo Senedict Kabadu akirmano kudo ori Saa 19: 45 sion kushukun pamoji no Kujugo Benedict K nkutono.

## **APPENDIX 4: LIST OF CONSULTED STAKEHOLDERS**

	N			0.0
	MATOHORIO	TA	KIKAD	CAN
	MASUALA FA	DAM	po Rak	EWASHI
•	JINA ICAMILI	CHEO		P. Leave
4 -	Simon.m. Meaners!	MIKITIMIA		
2	MATHIAS MORAJI	MIKITI NGLOS	Swa Strawing	0757-902429
3	STAN Susi	Mynts	( home 5	D=542534
4	Kose hutena	V-11-	115	075664144
5	Thorias S. Maabila	-11-	The sabila	0753 664993
6	Juna RusHowa		Mauras	0762062265
7	LUSHONA MSUKA	11	Lorda	0756 6747
\$	JAMES MAHWAHWA		JeMU51	0759423072
9	Simon Madiles -	4	and service	075269576
11	Bolown - Lutema		professer,	0733660923
12.		WED	NHH Tales	
			- THINDY MARCH	
The Late				
		*		

## **APPENDIX 5: GRIEVANCE REDRESS FORM**

		GRIEVANCE FORM				
Grievance Number:			Copies to be for	warded to:		
Name of Recorder:		(	(Original) Recei	ver Party:		
Region:						
District:		(	(Copy) Respons	sible Party:		
Ward:						
Village :						
Sub- village (Village/G	nfl:					
	- O					
Date:			2000			
		MATION ABOUT THE GRI	EVANCE			
DEFINE THE GRIEVAN	ICE:					
	INFORM	ATION ABOUT THE COM	PLAINANT			
Name:			Form of Recei		ipt	
Telephone No.:			Written			
Address:			• Mail			
Region:			Informal			
District:		110111100111111111111111111111111111111	Telephone			
Ward:			Community/informal Meetin			
Village :				Other, spec	cify	
Sub- village (Village/Go	d)				************	
		DETAILS OF GRIEVANCE	E			
Access to Land and Resources: I lands grazing land house commercial site other (specify)	Damage to: • house • land • livestock • means of livelihood • other (specify)	Damage to Infrastructure or Community Assets:  • passageway  • water sources, water infrastructure for irrigation/animals  • drinking water  • other (specify)	Decrease or Livelihood:  agriculture  animal hu  off-farm a  other (spe	e sbandry ctivity	Traffic Accident  injury to persons  damage to properly  damage to livestoc  other (specify)	
Incidents Regarding Land Acquisition and Compensation (Specify)	Relocation Process, (Specify)	Land Redistribution Process (Specify)	Employment and Recruitment (Specify)		Other (Specify)	

## APPENDIX 6: LAND/HOUSEHOLD FORM QUESTIONNAIRE

## LAND (FARM) OWNER'S QUESTIONNAIRE

	onnaire Number
	ewee name
	if the interviewer
_	name
	f interview
	n of the property from the centre of the road
1 031110	in or the property from the centre of the road
Partic	ulars of the property owner
	of the property owner
	r of the property owner
	of the property owner
Age of	the property owner
1.	What is the source of income of your household?
2.	Does your household currently have access to arable land that is used, for cultivation and which is
	within the sub-project? (Circle the answer)
	Yes
	No
3.	How did you access the land you own?
	Inherited
	Bought
	Allocated by village government
	Rented
	Given freely by a friend
	Borrowed
	Others (specify)
4.	When did you access the land you own?
5	What is the size of the farm you own?
٠.	acres
6.	What is the size of your farm cultivated per season?
	acres
7.	How many seasons do you cultivate your farm?
	Once per year
	Twice yearly

_	Throughout the year by irrigation Others (specify)
	Which kind of crops do you cultivate normally?  Beans
	Maize
	Rice
^	Others (specify)
9.	Amount of crops produced (in sacks -100kgs)?
40	
10.	Are the crops cultivated used for?  Food
	Business
	Food and business
11.	How much do you earn per seasonal from farm products?
12.	What proportional of crops you expect to loose from the land within the RoW (in sacks of 100 Kg)
13.	What improvement would you like to see after completion of Mapembasi sub-project (Positive impact of introducing sub-project)
14.	What are negative impacts do you think will affect your living by losing that portion of land?
	Do you prefer compensation for the lose of your land?
	Yes
	No
15.	If yes, what is your preference for compensation? a) Cash b) in kind
16.	If you were given a chance to select another place for the project, what could be your suggestion?
17.	If you were given an opportunity to sell your land, what could be the value of that land?
18	Do you own livestock?
10.	Yes
	No
19.	What type? Poultry
	r outrry

	Cows Goats Pig Others (specify)
20.	How many livestock do you have per category? (Indicate above)
21.	If is for business, how much do you earn per month?
22.	Any other comments

Interviewer's name							
Household number							
Name the household head							
Position of the property							
GPS Location (UTM) Homestead E 04	Е				N		
Mtaa name							
Ward name							
District name							
Date of Interview	/05	)	/ 2015				

BASELINE SURVEY QUESTIONNAIRE HOUSEHOLD QUESTIONNAIRE FOR CONSTRUCTION OF BUHONGWA DUMPING SITE (MWANZA)

# Q 2 Please tell us about the members who make up your household

N O	Name	Relatio n HH	Sex 1=m	Age (yrs)	Marital Status Umeoa/umeolewa	Education	Primary Employment	Read/write	Income
			2=F	(yrs)	omeou/ameoiewa		Status		
1									
2									
3									
4									
5									

Relationship*1	Residential status*2	Education	Primary Employment Status *3		quency of come
1- Household head (HH)			1-Pre-school children (5 years / younger)	1-	Regular
2- Spouse of HH		0= nil	2- Student/scholar		and
3- Son / daughter of HH			3-Formally Employed (with wage/ salary)		stable
4- Son-in-law/daughter-in-law		1=Grd 1 -7	that takes place of a regular basis	2-	Intermit
of HH			4-Informal employment (eg hawkers, barmaids, casual		ted but
5-Grandchild of HH		2=Form 1 – 4			stable
6-Parent of HH					

7-Parent-in-law of HH	3=	5-Unemployed –refers to actively seeking any type of	3-	Irregula
8-Brother/sister of HH	Form 5-6	employment (formal or casual/informal )at least once over		r and
9- Cousin	4=	the past 3 months		insecur
10-Grandparent of HH	College	6-Home/not seeking work (domestic responsibilities, looking		е
11-Adopted/foster/step child	_	after children)		
12-Other relative		7-Pensioner,receiving a pension		
13- Not related but dependent		8- Disabled and not employed		

# Q 3.1 Description of Main Homestead structure:

NO	Main purpose of building 1=Multifunctional residential 2=Sleeping 3=Kitchen only 4=Toilet, Shower 5= Combined residential business only (specify business) 6=Business only (specify) 7=Spiritual house 8=Other (specify)	Photo No.	No. of Rooms	Round House 1= yes 2= no	Length (m)	Width (m)	Floor 1= Mud, Earth 2=Concret e 3=Other (specify)	Walls 1= Mud Block 2= Mud Block with plaster 3=Concrete blocks 4=Clay (Burnt) 5=Reeds or Sticks 6=Plastic 7=Tin 8=Other (specify)	Roof 1= No roof 2=Thatch 3=Tin 4=Tiles 5=Tin and Thatch 6=Plastic 7=Other (specify)	
	TOTAL									]

3.3 Does th	any year has the hon te household head ha nousehold head livi	ave anothe	er home? 1	= Yes Where? er home? 1 = Yes	Where?	2 =	No 2 = N	lo
3.6 If tenant	s are accommodate	ed on the	property, pl	ease establish the	following:			
	nants accommodat			Monthly income for				
Number of accommod	tenants currently dated			Owners relationsh	nip to tenar	nt		
3.7 If the are	ea is used for busin	ess purpo	ses, specif	y what type of busi	iness			
4. <b>Oth</b>	er Structures /F	ixed Ass	ets on the	site				-
	_			Main	Constructio	n Material		
No. of Structures	Purpo	ose		eeds 2= Sticks (Wi dge 5=Concrete 6= cify)				
ii) iii) iv) v) vi)	Analysis How many women a The status of women Women organization Women participation HIV/ AIDS infection i Development activitie women  rking on the projec	in the pro in Leaders n relation t es supporti t area, wh purposes	ject areaship at all le o gendering at are they obtained?	evelsdoing?(Tick in the box of	the right ar			
Rain water				mmunal pump on th	e site			
Traditional	Well	E	Buy water					

Protected Communal pur off the site	np	Other (specify		
8. How long does it take	to walk to t	he sources of drinkin	g water from your hor	nestead (minutes)
<ul> <li>9. What is the amount of</li> <li>Less than 1 bucket of</li> <li>1bucket</li> <li>2 bucket</li> <li>More than 2 buckets</li> </ul>		umed per person per	day? (Circle the answ	er)
<ul> <li>10. What is the quality of</li> <li>Taste</li> <li>Clearness</li> <li>Other (specify</li> <li>11 .Please indicate the e</li> </ul>	v)	` 		ousehold and provide
the estimated monthly c	osts			р
Lighting	Tshs	Cooking	Tshs	
12. How far do your hous	sehold mem	bers walk to reach th	e source of energy? _	
13. How often do you co	llect fuel? _			
14. What problems do yo	ou have with	vour current source	of energy?	
			o,	
15. What is your coping	mechanism'	?		
16. Please tell us how yo	ur househo	ld disposes refuse. (l	iquid and solid	

17. Did any members of your household suffer from the following disease/maladies in the past six-month? If yes please tell us how many of the household members were affected by each?

Disease /Malady	No. affected	Disease /Malady	No. affected	Disease /Malady	No. affected
TB		Skin flash		HIV/AIDS	
Malaria		Diarrhea		Other (name it)	

18. Are there graves belonging to the	ne homestead situated in the impacted zone by the project?
1 Yes (Number of graves)	2 No

19. Does your homestead currently have access to arable land that you used, for cultivation and which is within the project area?

(Circle the answer) 1 Yes 2 No

20. IF YES. What area of your land is within project area?

zorn rzo, macaroa or you	1	· ·	I
Fields	Grid No	Area (Acres)	Percentage (only as
		,	alternative
			alternative
A) Within Project Area			
Mashamba 1a			
Mashamba 2a			
B) Outside project			
area			
Mashamba 1 b			
Mashamba 2b			

# 21. What method of ploughing do you use? (Tick in the box in every method that have been mentioned)

Hired tractor	Hired donkeys	Own cattle	Others	
Hired cattle	Own tractor	Own donkeys		

#### 22. If fields are not cultivated this year, why?

23. How many trees do you have of the following varieties that are productive?

Туре	Mashamba 1	Mashamba	Туре	Mashamba 1	Mashamba 2
Mango	1		Banana		
Papaya/Pawpaw			Guava		
Lemon/Lime			List (local fruiting tree)		

<b>24. Was ther</b> 2 No	e food shortag	e in the househ	old at any time	last year? (Circle the ans	swer) 1 Yes
25. Could yo Month (s)	u tell us which	months were p	eriods in which	n the household had inad	equate food?
January	February,	March	April _	May	June
July	August	September	October	November	
December					
26. Do you o	wn livestock in	your househol	d? Circle the a	nswer) 1 Yes 2 No	
		are grazed dur	ing		
Rain seaso					
Dry seasons	3				
		tivities that mig			
30 What are	the economic a	ctivities planne	d to take place	in this area ?	
31. How will	the road projec	t impact the de	velopment of t	he area	
32. What are	the main empl	oyments availa	ole in this area	?	
following so		•	•	ived by your household th) We are only intereste	
Migrant					Tshs
remittances	Calaria		ont househald	on homostand site!	
Formal		s, wages of resid	ent nousehold	on homestead site/	
Employment	t membe	rs		no local	

Self Employment	Gross profits from self-employment	From property within the RoW	
		Property outside RoW	
Agriculture	Livestock sales/		
	Crop, vegetable, fruit, nut sales/		
	Animal product sales/		
	Other/		
Other			
Total cash income	for the last month		

## 32. What is the household average income per annum? (Cash in Tshs)

33. Please indicate Expenditure on the following items from Jan -May 2015 (IF ANY)

Item	Tshs	Item	Tshs	Item	Tshs
Food & personal		Household		Rental (housing)	
items		energy			
Transport costs		Telephone (cellular)		Agricultural expenses	
School expenses		Water costs		Agricultural expenses – livestock	
Clothes		Medical expenses		Buildings or building improvements	
Burial society , savings		Furniture		Other	

34. Estimated income from agricultural sales

Agricultural	Value	Agricultural	Value	Agricultural Product	Value
Product	(Tshs)	Product	(Tshs)		(Tshs)
Crops		Nuts		Milk, dairy products	
Vegetable		Beer from		Eggs	
		fruit/nuts			
Fruit		Livestock sales		Other (specify)	

35. Obtain the following information on household members involved in informal/small business

Name	Nature of Business	Frequency **	Location of Business	Location of Market

Refer to Q2\*\* Indicate whether 1=daily, 2=weekly,3= monthly, in season or occasionally

### 36. What problems do you have in Sending your children to school (If any)

37. In the following table, please indicate the number of working items that are available in the household

Item	Number	Item	Number	Item	Number
Telephone (table)		Cell phone		Chair/Bankstool	
Radio		Sewing machine		Beds	
Television set		Maize mill		Bedroom suite	
Private Car		Plough		Lounge/dining suite	
Tractor		Private toilet		Gas stove	
Ox cart		Hi-fi-set/music system		Refrigerator	
Wheelbarrow		Table		Other (specify)	
Bicycle					
Bajaj					

38. Indicate in the following table the names, location and distance from the homestead to the following public services

	Name	Location (Name of Mtaa)	Distance from homestead
Church		,	
Mosque			
Primary school			
Secondary school			
Bus stop			
Clinic			
Farm			
Market			
Shop			
Water source/pump			
Preferable grazing area			
Border			

39. Establish how the road project will impact on the homestead's access and movement patterns:

	Affected by project		Reason why access would be affected
	Yes	No	
Access to close friends			
Access to Church*			
Access to Mosque			
Access to school*			

Access to bus stop*						
Access to clinic*						
Access to close family						
Access to shop*						
Access to market						
Access to farm						
Access to water						
source/pump						
Livestock's access to						
grazing						
Access to work						
41. Do you know about	the project? (C	ircle the answer) 1	Yes 2 No			
41. Do you know about	ille project: (O	il cie tile aliswei)	165 2110			
42. What improvement v	vould you like t	to see on each servi	ce?			
43. If you need to be res	ettled where w	ill your Resettlemen	t choice be?			
44. Are there any other comments that you would like to make about the proposed project?						
			uded in this survey/			
Sign:	F	Position	uded in this survey/ Signature/Thumbprint	Date		
	F	Position Household Head		Date		
	F H	Position		Date		

# APPENDIX 7: LIST OF NGOS AND CBOS IDENTIFIEDIN THE PROJECT AREA

S/N	NGOs/CBOs/FBOs	ACTIVITIES	GEOGRAPHICAL COVERAGE
1.	CARE &SUPPORT FOR VULNERABLE CHILDREN'S ORGANISATION	Capacity building	Nyamagana
2.	THE INSTITUTE OF HEALTH AND ENVIRONMENTAL EDUCATION TANZANIA	Environment	Nyamagana
3.	JUNIOR 9 FOUNDATION	Vulnerable group	Nyamagana
4.	TUMAINI NA UPENDO MISSION	Health	Nyamagana
5.	BUHONGWA FAITH CHILDREN CENTRE	Vulnerable children	Nyamagana
6.	WOMEN IN MEDIA ORGANISATION	Capacity building	Nyamagana
7.	WELFARE OF ANIMAL AND PRESERVATION OF ENVIRONMENT	Environment	Nyamagana
8.	SOCIAL STABILITY AND DEVELOPMENT	Multi sectors	Nyamagana
9.	UMOJA WA WAMACHINGA	Social service	Nyamagana
10.	TANZANIA YOUTH SURVIVAL	Health	Nyamagana
11.	INTERGRITY CHILD CARE ORGANISATION	Multi sector	Nyamagana
12.	MWANZA YOUTH AND CHILDREN NETWORK	Multi sectors	Nyamagana
13.	HAKIMAENDELEO	Social service	Nyamagana
14.	TANZANIA HOUSE OF EMPLOYMENT CREATION	Multi sectors	Nyamagana
15.	NYAMAGANA EDUCATION FOUNDATION	Education	Nyamagana
16.	ACTION ON RIGHTS ORGANISATION	Social service	Nyamagana
17.	TANZANIA DIVORCED WOMEN ASSOCIATION (TADIWA)	Social service	Nyamagana
18.	FARIJIKA COMMUNITY DEVELOPMENT AND RIGHTS ORGANISATION	Social service	Nyamagana
19.	COMMUNITY EMPOWERMENT AND DEVELOPMENT INITIATIVES	Economic empowerment	Nyamagana